From: Kimi Shigetani
To: Taber, Toni
Cc: Chris Chaffee

**Subject:** FW: District 3 Redistricting

**Date:** Friday, October 08, 2021 11:22:21 AM

[External Email]

FYI

From: Julie Hardin <

**Sent:** Friday, October 8, 2021 10:55 AM

To: Kimi Shigetani <

Subject: District 3 Redistricting

I am writing to strongly protest the proposed splitting up of District 3 in the current redistricting process. Splitting District 3 will leave downtown San Jose with virtually no voice, although Naglee Park, Northside, Hensley and the other areas in D3 have similar interests and issues. This is unacceptable for the residents of downtown. I will be contacting others in the city and the state to state my opinions as well.

Regards, Julie Hardin

t and long time downtown resident

From: Kimi Shigetani
To: Taber, Toni
Cc: Chris Chaffee
Subject: FW: District 3


**Date:** Friday, October 08, 2021 9:51:19 AM

#### [External Email]

#### Hi Toni-

As there is no city referenced, I am assuming this is for San Jose. Let me know if that is not the case.

I also did receive a phone call from a gentleman who was very upset that the districts were divided up by socioeconomic lines. I did ask him to email us as well so we had written testimony. I am happy to respond to this group and direct them to email you if you'd like, or if you want to them to reach out to the commissioners.



I'm appalled that our current district would be broken up. The concerns of the Julian/St. James and Northside and Japantown groups are closely linked to the downtown core and we should not be excluded from that district. What can we do to fight this? Who do we contact, other than you?

Thank you, Suzanne Morrone

From: <u>Kimi Shigetani</u>

To: <u>Taber, Toni; Chris Chaffee</u>
Subject: FW: Failure Notice

**Date:** Friday, October 08, 2021 11:44:08 AM

[External Email]

From: Paul Prange <

**Sent:** Friday, October 8, 2021 11:35 AM

To: Kimi Shigetani <

Subject: Fw: Failure Notice

---- Forwarded Message -----

From: "

**Sent:** Friday, October 8, 2021, 11:17:43 AM PDT

Subject: Failure Notice

Sorry, we were unable to deliver your message to the following address.

<

No mx record found for domain=redistictingpartners.com

----- Forwarded message -----

I am highly concerned with the dissolution of District 3 in the proposed redistricting of San Jose. District 3 both represents the oldest parts of San Jose and the most urban portions of the City. It represents some of the most diverse and unified census tracks with a long history of working as successful vibrant communities. Many of these communities would be broken up by the proposed changes.

The concerns of the urban core are different from the suburban areas of San Jose by breaking up that core into up to 4 different districts you are effectively silencing the most densely populated and economically diverse communities within San Jose.

For instance, the Urban core has a huge issue with homelessness, that is not shared by the more suburban areas, we also have the oldest housing stock and infrastructure within the City, while lacking access to many city services available in suburban parts of San Jose..

My concern is that Urban high-density issues such as proper transportation infrastructure, and allocation of City facilities already absent downtown would

disappear completely without representation.. The Downtown has only one community center, and last year offered only one summer camp program for over 100,000 people. It is always easier to build where land is cheaper this new designation removes any possibility to add more resources to the already blighted urban core.

The last few years have led to more resources being added to the urban core through aggressive work by elected officials teaming up with non-profits and for-profit companies. This would disappear without representation.

Finally, the maps are only cutting up the least affluent communities (3,5,7) the most affluent districts (1,9,10) are remaining mostly unchanged. This is destroying long-developed communities in the poorest portions of San Jose. Looking strictly at demographics without looking at cultural and economic factors will lead to those most needing representation being those least likely to receive it.

I look forward to your response.

Thank you

Paul Prange

San Jose, CA 95112

From: Kimi Shigetani
To: Taber, Toni
Cc: Chris Chaffee

**Subject:** FW: Redistricting in San Jose **Date:** Friday, October 08, 2021 2:11:39 PM

[External Email]

From: Lynne Stephenson <

Sent: Friday, October 8, 2021 2:10 PM

To: Kimi Shigetani <

Subject: Redistricting in San Jose

### To whom it may concern:

I live in Naglee Park in downtown San Jose. On South 17th Street, which is currently in District 3. I have become aware of the proposal to move the boundaries of the districts. The current proposal would cut us off from the downtown core and San Jose State, and even Northside, I think, which are the areas which which we most identify and have the most communication and community investment.

I am continually puzzled why the powers that be continue to ignore the residents and our needs and wishes. We are being assaulted on all sides by housing bills, higher energy prices, crumbling infrastructure, homeless issues and higher taxes.

Can't Sacramento and the city leave us alone for a while, or at least ask us what we want before you wage another assault upon us?

Lynne Stephenson

San Jose, CA 95112

From: redistricting
To: Taber, Toni
Subject: Fw: Redistricting

**Date:** Friday, October 08, 2021 2:07:47 PM

From: Tod <

Sent: Friday, October 8, 2021 11:30 AM

To: Peralez, Raul <

**Cc:** Liccardo, Sam < redistricting < redistricting < vendomesj.bod <

**Subject:** Redistricting

[External Email]

### Raul,

We are just seeing the proposed first three drafts for redistricting (and were not aware of any distribution to the general public?). It is hard to decipher the actual neighborhood changes but it looks like the Vendome is carved out from the downtown (separated from neighboring Japantown and Hensely districts) which would seem strange? Is this correct?

It also appears that District 3 is without representation on the committee?

Is it possible to provide maps with better (at least darker vs light gray) street mapping? And also an overlay of existing vs proposed would be helpful to highlight changes?

We would also like to confirm whether or not D3 has representation on the committee and if not how would we be able to get someone added?

Thanks,

Tod Williams Hawthorne Way

## FW: Redistricting in San Jose - input for 14 Oct meeting - review draft maps

Taber, Toni <toni.taber@sanjoseca.gov>

Tue 10/12/2021 2:46 PM

To: Roche, Megan < megan.roche@sanjoseca.gov>

This is separate from the email we received from her on Monday.

From: Cheryl < Sent: Friday, October 8, 2021 6:28 PM

**To:** Taber, Toni <toni.taber@sanjoseca.gov>; Cheryl Lubow <

Subject: Redistricting in San Jose - input for 14 Oct meeting - review draft maps

You don't often get email from . Learn why this is important

[External Email]

Hi Toni,

I live in downtown San Jose in Naglee Park. I am strongly opposed to the dissolution of District 3 in the proposed City of San Jose Draft Plans A, B & C. Naglee Park has strong ties to downtown and it is part of the diversity of the core of our city.

The current proposals would cut us off from the downtown core and the communities that we have identified with and communicated with for decades.

It also appears that District 3 is the only district without representation on the committee. How do we remedy this?

Also, I am very concerned that the redistricting is happening very late -- perhaps due to the census delay related to the pandemic -- and it is thus being rushed without sufficient public input. The point of moving away from elected officials being the sole decision makers for redistricting was to give the public a voice in the process. At this point in time, I think it is best to make minimal changes instead of rushing into huge shifts in the district boundaries that will create a negative impact on the community.

Thank you, Cheryl

# FW: San Jose redistricting feedback

Taber, Toni <toni.taber@sanjoseca.gov>

Tue 10/12/2021 2:38 PM

To: Roche, Megan < megan.roche@sanjoseca.gov>

From: Kimi Shigetani <

Sent: Friday, October 8, 2021 8:04 PM **To:** Taber, Toni <toni.taber@sanjoseca.gov> Subject: Fwd: San Jose redistricting feedback

[External Email]

### Get Outlook for iOS

From: Kristen < Sent: Friday, October 8, 2021 8:00:58 PM

To: Kimi Shigetani < >; RC3@sanjoseca.gov < RC3@sanjoseca.gov >;

RCCW@sanjoseca.gov <RCCW@sanjoseca.gov>; RC9@sanjoseca.gov <RC9@sanjoseca.gov>; RC8@sanjoseca.gov <RC8@sanjoseca.gov>; RC7@sanjoseca.gov <RC7@sanjoseca.gov>; RC6@sanjoseca.gov <RC6@sanjoseca.gov>; RC5@sanjoseca.gov <RC5@sanjoseca.gov>; RC4@sanjoseca.gov <RC4@sanjoseca.gov>; RC2@sanjoseca.gov <<u>RC2@sanjoseca.gov</u>>; <u>RC1@sanjoseca.gov</u> <<u>RC1@sanjoseca.gov</u>>

Cc: Raul Peralez < raul.peralez@sanjoseca.gov >

Subject: San Jose redistricting feedback

Hello Redistricting Partners and Redistricting Committee Members,

I hope you are doing well. Thank you for your work thus far on this project. I'm sure it is not an easy task.

I recently had a change to review the proposals for San Jose's new district lines.

It's my understanding that redistricting is meant to ensure that each resident of San Jose is equally represented in government and has a voice. The three proposals that have been presented, appear to destroy the only urban district within the City - District 3. By splitting up District 3 you will make it impossible for urban residents to advocate for ourselves by stifling our voices among suburban counterparts. It will also make it more difficult to elect an official who will truly represent us and our unique needs downtown.

It's my understanding that this practice is called "cracking." According to commoncause.org cracking is used "to fragment concentrations of minority populations among multiple districts to ensure that they have no effective voice in any one district. For example, if a community could be 60 percent of one district but is instead split so that it is 30 percent of two different districts, "cracking" has occurred. In other words, instead of having the political power to elect a candidate of their choice in one district, the minority group has been split up in such a way so that they do not have enough political power to elect a person of their choosing in any district."

I live in the Northside community in downtown San Jose, which I believe is the oldest neighborhood of San Jose

with the oldest neighborhood association. This area is clearly what should be considered a "community of interest." Northside Neighborhood Association sg. I believe all of your proposals split this neighborhood in at least two.

Northside Neighborhood Association sg

What's also concerning is the clear inequity behind the decision to leave affluent suburban districts intact. This is yet another clear tactic to continue to marginalize residents based on socioeconomic interest. Please go back to the drawing board on this one.

Regards, Kristen Strubbe Resident of District 3

## FW: District 3 Redistricting - Feedback

Taber, Toni <toni.taber@sanjoseca.gov>

Tue 10/12/2021 2:44 PM

To: Roche, Megan < megan.roche@sanjoseca.gov>

From: Cynthia Batchelder

Sent: Saturday, October 9, 2021 9:33 PM **To:** Taber, Toni <toni.taber@sanjoseca.gov>

Cc: Nguyen, Mindy <Mindy.Nguyen@sanjoseca.gov>; Victoria Taketa

Subject: District 3 Redistricting - Feedback

[External Email]

Hi Toni,

Reviewing the three drafts for restricting, please find my feedback below. All drafts are splitting historic downtown neighborhoods into two or more districts and pulling historic neighborhoods out of the downtown D3 district.

Draft C - Japantown split between District I and District B

Draft B - Japantown split between District F, District C, and District D - three districts if I read the maps correctly truly hoping I am reading that wrong.

Draft A - District F shows Vendome completely cut off from the downtown corridor. This plan actually diverts from the North 1st Street Local Transit Village plan

https://www.sanjoseca.gov/your-government/departments-offices/planning-building-codeenforcement/planning-division/citywide-planning/urban-villages/urban-village-plans-under-development/north-1st-street

Note the maps are all hard to read, so hopefully I read them correctly. But splitting a neighborhood into two or three districts makes no sense to me - how did that happen?

Thank you for your time and looking forward to your response.

Cynthia

Japantown Resident

NOTE - I am writing this as a Japantown resident and not representing JNA.

## FW: Correction: District 3 Redistricting - Feedback

Taber, Toni <toni.taber@sanjoseca.gov>

Tue 10/12/2021 2:59 PM

To: Roche, Megan < megan.roche@sanjoseca.gov>

From: Cynthia Batchelder <

Sent: Sunday, October 10, 2021 4:44 PM **To:** Taber, Toni <toni.taber@sanjoseca.gov>

Cc: Nguyen, Mindy <Mindy.Nguyen@sanjoseca.gov>; Victoria Taketa <

**Subject:** Correction: District 3 Redistricting - Feedback

[External Email]

After further review of Draft C, Japantown is split into 3 districts in that draft too - District A, District B and District

Thank you

On Sat, Oct 9, 2021 at 9:33 PM Cynthia Batchelder < > wrote:

Hi Toni,

Reviewing the three drafts for restricting, please find my feedback below. All drafts are splitting historic downtown neighborhoods into two or more districts and pulling historic neighborhoods out of the downtown D3 district.

Draft C - Japantown split between District I and District B

Draft B - Japantown split between District F, District C, and District D - three districts if I read the maps correctly - truly hoping I am reading that wrong.

Draft A - District F shows Vendome completely cut off from the downtown corridor. This plan actually diverts from the North 1st Street Local Transit Village plan

https://www.sanjoseca.gov/your-government/departments-offices/planning-building-codeenforcement/planning-division/citywide-planning/urban-villages/urban-village-plans-underdevelopment/north-1st-street

Note the maps are all hard to read, so hopefully I read them correctly. But splitting a neighborhood into two or three districts makes no sense to me - how did that happen?

Thank you for your time and looking forward to your response.

Cynthia

Japantown Resident

NOTE - I am writing this as a Japantown resident and not representing JNA.

# FW: Redistricting - District 3 input - Draft Map Review

City Clerk <city.clerk@sanjoseca.gov>

Tue 10/12/2021 7:39 AM

To: Roche, Megan < megan.roche@sanjoseca.gov>

From: Ann L < Sent: Sunday, October 10, 2021 3:45 PM To: RC10 <RC10@sanjoseca.gov>; RC1 <RC1@sanjoseca.gov>; RC2 <RC2@sanjoseca.gov>; RC4 <RC4@sanjoseca.gov>; RC5 <RC5@sanjoseca.gov>; RC6 <RC6@sanjoseca.gov>; RC7 <RC7@sanjoseca.gov>; RC8 <RC8@sanjoseca.gov>; RC9 <RC9@sanjoseca.gov>; Ann L < >; City Clerk <city.clerk@sanjoseca.gov>; Taber, Toni <toni.taber@sanjoseca.gov> Subject: Redistricting - District 3 input - Draft Map Review Some people who received this message don't often get email from Learn why this is important [External Email]

Hi,

Please include this as input for your October 14th meeting.

I live in Naglee Park in District 3. I have reviewed the three Draft Maps.

It is very disturbing to see that Naglee Park is being removed from the downtown that we have known for decades. On two of the maps, we are being detached from our neighborhoods on the Northside, who we have a strong bond with on the Northside. One one of the maps, we are being cut off from San Jose State where we have always had a close connection with San Jose State professors living in our neighborhood.

From looking at the cutouts for district 3, 5 & 6, it looks like someone has an interest in carving out areas that best suit their interests. The other districts are more uniform without specific cutouts for small neighborhoods that have been part of those communities for many years.

I would like to know who made the decision to dismantle downtown & who made the decision to remove Naglee Park from it's long-time ties to the downtown community.

Apparently, District 3 does not have a representative on the committee and did not have a representative present at the District 3 public meeting on Sept. 11. And, our Council Member has chosen not to refill the position.

This is unacceptable! The purpose of having committees, instead of having elected officials make all the decisions about redistricting, was to give the public a voice in the redistricting.

Please let me know how our input can be included and what the process is for making changes to these maps.

Thank you Ann

# FW: Redistricting - District 3 - Draft Map Review - Input for Oct. 14th meeting

## City Clerk <city.clerk@sanjoseca.gov>

Tue 10/12/2021 7:39 AM

To: Roche, Megan < megan.roche@sanjoseca.gov>

om: Maxine Lubow <			
ent: Sunday, October 10, 2021 7:04 PM			
: RC10 <rc10@sanjoseca.gov>; RC1 <rc1@sanjoseca.gov>; RC2 <rc2@sanjoseca.gov>; RC4</rc2@sanjoseca.gov></rc1@sanjoseca.gov></rc10@sanjoseca.gov>			
RC4@sanjoseca.gov>; RC5 <rc5@sanjoseca.gov>; RC6 <rc6@sanjoseca.gov>; RC7 <rc7@sanjoseca.gov>; RC8</rc7@sanjoseca.gov></rc6@sanjoseca.gov></rc5@sanjoseca.gov>			
RC8@sanjoseca.gov>; RC9 <rc9@sanjoseca.gov>; Maxine Lubow &lt;</rc9@sanjoseca.gov>			
city.clerk@sanjoseca.gov>; Taber, Toni <toni.taber@sanjoseca.gov></toni.taber@sanjoseca.gov>			
Subject: Redistricting - District 3 - Draft Map Review - Input for Oct. 14th meeting			
You don't often get email from Learn why this is important			
[External Email]			

Hi,

I live in the Naglee Park neighborhood of District 3. I recently saw that all of the draft maps would remove our neighborhood from downtown and merge it with the Eastside.

I object to the proposed splitting up of District 3 in the current redistricting process. Naglee Park has strong ties with downtown. Some of us have our businesses downtown and our children attend local elementary schools.

If you want to change the boundaries, a natural boundary such as Coyote Creek should be used. The neighborhood west of Coyote Creek, which includes Naglee Park, should remain with downtown San Jose.

This process has taken place too quickly without enough community input. I will be attending the remaining meetings and voicing my strong opposition to the current draft maps.

Thank you, Maxine M.

## FW: Redistricting - draft map input - District 3

City Clerk <city.clerk@sanjoseca.gov>

Tue 10/12/2021 7:40 AM

To: Roche, Megan < megan.roche@sanjoseca.gov>

From: Froggy Sent: Sunday, October 10, 2021 7:17 PM To: RC10 <RC10@sanjoseca.gov>; RC1 <RC1@sanjoseca.gov>; RC2 <RC2@sanjoseca.gov>; RC4 <RC4@sanjoseca.gov>; RC5 <RC5@sanjoseca.gov>; RC6 <RC6@sanjoseca.gov>; RC7 <RC7@sanjoseca.gov>; RC8 <RC8@sanjoseca.gov>; RC9 <RC9@sanjoseca.gov>; Froggy < >; Taber, Toni <toni.taber@sanjoseca.gov>; City Clerk <city.clerk@sanjoseca.gov> Subject: Redistricting - draft map input - District 3 You don't often get email from Learn why this is important [External Email]

Hi,

I have lived in Naglee Park in downtown San Jose for 45 years. I cannot believe that this redistricting process is being railroaded through to remove my neighborhood from its long-time ties with our downtown roots in San Jose.

Certainly everything west of William Street Park is an integral, well-established part of downtown and should remain with downtown.

The maps need to be modified to reflect input from our Naglee Park community.

Thank you, Raymond

# FW: Redistricting - D3 input for review of draft maps

### City Clerk <city.clerk@sanjoseca.gov>

Tue 10/12/2021 7:40 AM

To: Roche, Megan < megan.roche@sanjoseca.gov>

From: Joanne Cash Sent: Sunday, October 10, 2021 10:01 PM

To: RC10 <RC10@sanjoseca.gov>; RC1 <RC1@sanjoseca.gov>; RC2 <RC2@sanjoseca.gov>; RC4

<RC4@sanjoseca.gov>; RC5 <RC5@sanjoseca.gov>; RC6 <RC6@sanjoseca.gov>; RC7 <RC7@sanjoseca.gov>; RC8

<RC8@sanjoseca.gov>; RC9 <RC9@sanjoseca.gov>; City Clerk <city.clerk@sanjoseca.gov>; Taber, Toni

<toni.taber@sanjoseca.gov>

Subject: Redistricting - D3 input for review of draft maps

Some people who received this message don't often get email from Learn why this is important

[External Email]

#### To: Redistricting Committee

I live in Naglee Park in downtown San Jose. I read the below input on your presentation from Redistricting Partners. The input was to "Keep downtown San Jose together". But apparently, the commission has decided to divide up most of downtown. Who voted to do this? Why is Naglee Park being excluded from downtown after all of these years? The neighborhood west of Coyote Creek should be kept with downtown San Jose because we have a long history of community involvement. It is not fair to disassociate us with the community where our hearts have been for many, many years!

Communities of Interest

In-Person and Submitted Testimonials

The public has started engaging and sending their community of interest input to the City.

Keep Penitencia neighborhood in District 4

Delmas Park and Downtown West should be in the same district

Keep Filipino American community together Important Place: Filipino Community Center on North 6th St.

#### Keep downtown San Jose together

Keep Berryessa together

Joanne Cash

## FW: Redistricting - Review Draft Maps - D3 public input

City Clerk <city.clerk@sanjoseca.gov>

Tue 10/12/2021 7:41 AM

To: Roche, Megan < megan.roche@sanjoseca.gov>

From: Cheryl

Sent: Monday, October 11, 2021 8:55 AM

To: RC10 <RC10@sanjoseca.gov>; RC1 <RC1@sanjoseca.gov>; RC2 <RC2@sanjoseca.gov>; RC4

<RC4@sanjoseca.gov>; RC5 <RC5@sanjoseca.gov>; RC6 <RC6@sanjoseca.gov>; RC7 <RC7@sanjoseca.gov>; RC8

<RC8@sanjoseca.gov>; RC9 <RC9@sanjoseca.gov>; City Clerk <city.clerk@sanjoseca.gov>; Taber, Toni

<toni.taber@sanjoseca.gov>; redisticting@sanjoseca.gov; Cheryl Lubow <

Subject: Redistricting - Review Draft Maps - D3 public input

[External Email]

#### TO: Redistricting Committee

I live in downtown San Jose District 3 in the Naglee Park neighborhood. It is disturbing to see that the Redistricting Committee is advocating for removing our neighborhood from downtown and making it part of the East Side.

Naglee Park is intricately tied to downtown. We are affected by increased traffic through our neighborhood because of the continual increase in bike lanes on the main roads. We are involved in decision making for large construction & housing projects downtown. We will be directly affected by the planned BART station downtown as it will be subject to the same potential impacts of crime, vagrancy and congestion that most large cities face.

Dismantling downtown and alienating neighborhoods like Naglee Park will have an adverse effect on us. If the majority of our district is on the East Side, on the other side of 101, our voices will be minimized when it comes to those issues that directly affect us.

We have spent decades developing strong personal ties that give us a united voice with the other neighborhoods in downtown. It appears that none of this is being considered in the redistricting process.

Who drew these maps? Was it the commission members? Was it the Sacramento-based Redistricting Partners group?

Why are parts of the Eastside being carved out along Alum Rock (between Capitol and McKee) and being swapped for Naglee Park and surrounding neighborhoods instead of keeping the downtown neighborhoods together?

For reference, this is the link to the three Redistricting Drafts Maps:

https://sanjose.legistar.com/LegislationDetail.aspx?ID=5163026&GUID=45775C6C-C1A0-4961-8229-5E95B5D4BAA1

City of San Jose Draft Plan A, City of San Jose Draft Plan B & City of San Jose Draft Plan C

BTW – We did not have D3 commission representation at the D3 Public Hearing on Sept. 11 because the commission member had resigned.

I'm beginning to think that redistricting may have been better when elected officials had control over it. The current process is not proving to be equitable for the downtown neighborhoods.

Is there any space in the process to have our input count before this goes to Council in November?

Thank you,

Cheryl Lubow

## FW: Submission from Unity Map Table for Item V(1)(a) Re: Draft Maps

## City Clerk <city.clerk@sanjoseca.gov>

Tue 10/12/2021 7:47 AM

To: Roche, Megan <megan.roche@sanjoseca.gov>; Taber, Toni <toni.taber@sanjoseca.gov>

1 attachments (501 KB)

Dear Commissioners CSJ.pdf;

From: Jeffrey Buchanan

Sent: Monday, October 11, 2021 5:05 PM

To: RCCW <RCCW@sanjoseca.gov>; RC1 <RC1@sanjoseca.gov>; RC10 <RC10@sanjoseca.gov>; RC2 <RC2@sanjoseca.gov>; RC3 <RC3@sanjoseca.gov>; RC4 <RC4@sanjoseca.gov>; RC5 <RC5@sanjoseca.gov>; RC6 <RC6@sanjoseca.gov>; RC7 <RC7@sanjoseca.gov>; RC8 <RC8@sanjoseca.gov>; RC9 <RC9@sanjoseca.gov>; City Clerk <city.clerk@sanjoseca.gov>

**Subject:** Submission from Unity Map Table for Item V(1)(a) Re: Draft Maps

You don't often get email from Learn why this is important

[External Email]

#### Dear Commissioners:

On behalf of the Asian Law Alliance, La Raza Roundtable de California, Latino Leadership Alliance, NAACP SanJose/Silicon Valley, Silicon Valley Rising Action, and the South Bay Labor Council, we would like to submit the follow proposed Unity Map to the City of San Jose's Citizens Redistricting Commission.

### https://districtr.org/plan/62034

As the City considers how to approach redistricting, reflecting on the spread of voter suppression across the country and even recent events in our region that have divided communities, we decided it was important as groups representing the diversity of this City tto try to work together to produce a Unity Map as away to bring together communities of interest and build a consensus for fair, equitable lines across racial, ethnic and social divides.

This Unity Map would keep majority-minority Asian districts (D4 and D8) and one majority-minority Hispanic district whole communities of interest named throughout recent Commission hearings, including Willow Glen and North Willow Glen, Berryessa and Penitencia Creek, Delmas Park, Alum Rock Corridor, and more. Additionally, these lines would bring communities of interest in multifamily housing neighborhoods along the I-85 corridor together which had been previously divided. It would bring communities of interest in the Downtown Core and Downtown West together in order to address future planned development by creating a second western downtown district, with an evenly distributed number of Hispanic, Asian, and White population in addition with an eastern DowntownDistrict with a Hispanic plurality that retains the key landmarks of downtown: Mineta San Jose Airport, City Hall, and San Jose State.

While not reflected in the map, we would ask that the City keep the existing line around Reid Hillview, with the airport in D5 and housing in that Census Block in D8.

If you have any questions about this map, please contact Jeffrey Buchanan (

We hope the commission will consider this map. If possible, members of the Unity Mapping Table would request the opportunity to present it to the Commission for its consideration and discussion.

Please see see the attached letter also co-signed by Richard Konda, Executive Director, Asian Law Alliance; Bob Nuñez, President, NAACP San Jose-Silicon Valley; Victor Garza, Co-Chair, La Raza Roundtable; Lennies Gutierrez, Board Chair, Latino Leadership Alliance; Jean Cohen, Executive Officer, South Bay AFL-CIO Labor Council.

Regards,

Jeffrey Buchanan, Director of Policy











#### **Dear Commissioners:**

On behalf of the Asian Law Alliance, La Raza Roundtable, Latino Leadership Alliance, NAACP San Jose/Silicon Valley, Silicon Valley Rising Action, and the South Bay Labor Council, we would like to submit the follow proposed Unity Map to the City of San Jose's Citizens Redistricting Commission

#### https://districtr.org/plan/62034

As the City considers how to approach redistricting, reflecting on the spread of voter suppression across the country and even recent events in our region that have divided communities, we decided it was important as groups representing the diversity of this County to try to work together to produce a Unity Map as a way to bring together communities of interest and build a consensus for fair, equitable lines across racial, ethnic and social divides.

This Unity Map would keep whole communities of interest named throughout recent Commission hearings, including Willow Glen and North Willow Glen, Berryessa and Penitencia Creek, Delmas Park, Alum Rock Corridor, and more. Additionally, these lines would bring communities of interest in multifamily housing neighborhoods along the I-85 corridor together which had been previously divided. It would bring communities of interest in the Downtown Core and Downtown West together in order to address future planned development by creating a second western downtown district, with an evenly distributed number of Hispanic, Asian, and White population in addition with an eastern Downtown District with a Hispanic plurality that retains the key landmarks of downtown: Mineta San Jose Airport, City Hall, and San Jose State. While not reflected in the map, we would ask that the City keep the existing line around Reid Hillview, with the airport in D5 and housing in that Census Block in D8.

If you have any questions about this map, please contact Jeffrey Buchanan ( ). We hope the commission will consider this map, and we would like to request the opportunity to present it to the Commission for its consideration and discussion.

Signed,

Richard Konda, Executive Director, Asian Law Alliance

Bob Nuñez, President, NAACP San Jose-Silicon Valley

Victor Garza, Co-Chair, La Raza Roundtable

Lennies Gutierrez, Board Chair, Latino Leadership Alliance

Jean Cohen, Executive Officer, South Bay AFL-CIO Labor Council

Jeffrey Buchanan, Policy Director, Silicon Valley Rising Action

# FW: Keep FWBT Whole; Don't Split Business Districts

Taber, Toni <toni.taber@sanjoseca.gov>

Tue 10/12/2021 3:53 PM

To: redistricting <redistricting@sanjoseca.gov>

Another letter

From: Terry Christensen <

Sent: Tuesday, October 12, 2021 3:49 PM **To:** Taber, Toni <toni.taber@sanjoseca.gov>

Cc: Peralez, Raul <Raul.Peralez@sanjoseca.gov>; RC1 <RC1@sanjoseca.gov>; RC10 <RC10@sanjoseca.gov>; RC2 <RC2@sanjoseca.gov>; RC4 <RC4@sanjoseca.gov>; RC5 <RC5@sanjoseca.gov>; RC6 <RC6@sanjoseca.gov>; RC7

<RC7@sanjoseca.gov>; RC8 <RC8@sanjoseca.gov>; RC9 <RC9@sanjoseca.gov>

Subject: Keep FWBT Whole; Don't Split Business Districts

[External Email]

Redistricting Commissioners,

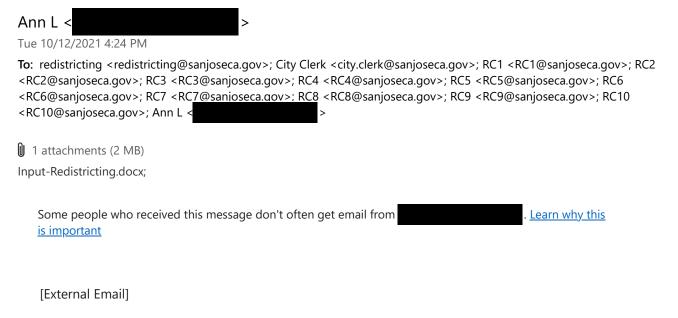
A note on two problems with the ABC draft maps:

- 1. Please DO NOT split the Five Wounds/Brookwood Terrace (FWBT) neighborhoods into two districts (3 and
- 5). (See the COI I submitted for FWBT.) These neighborhoods have worked together constructively since 2001 when the City created the Strong Neighborhoods Initiative and with CommUniverCity beginning in 2006. With CommUniverCity's help, residents developed a sophisticated master plan for the area. In 2013, the City of San Jose adopted that plan as the first four official urban villages under the 2011 General Plan. Among the on-going projects that affect the area and on which residents continue to work are planning for the Little Portugal BART station at N. 28th Street and the Five Wounds Trail which runs from Story Road to Highway 101. Residents have organized as BART Transit Village Advocates to plan for development around the station and as Friends of Five Wounds Trail (FFWT) to advocate for the trail (see <a href="www.fivewoundstrail.org">www.fivewoundstrail.org</a>).
- 2. Do not split the businesses along S. First Street, E. Santa Clara Street and Alum Rock Avenue into two districts. I served on the 2000 Redistricting Commission and we ran into this problem on Alum Rock Avenue between US-101 and King Road and the area of Little Portugal north of Alum Rock was being shifted into District 3. We solved the problem by keeping just the businesses fronting on the north side of Alum Rock Avenue in D5 along with those on the south side. You need to look at all the major streets in all districts to avoid such a split.

Thanks for your consideration and your work.

Terry Christensen CommUniverCity and **Professor Emeritus** San Jose State University


# Redistricting - Public Input - Draft Map Review



To: Redistricting Commission

Please find attached a 5-page word document that has my comments about the Redistricting process. The wording is minimal -- most of it is pictures of maps.

In my opinion, we need more effective outreach, community input and a review of the biased priorities that are being set for drawing new districts.



### To: Redistricting Commission

I live in Naglee Park in downtown San Jose and am opposed to my neighborhood being alienated from downtown and combined with the EastSide across Hwy 101.

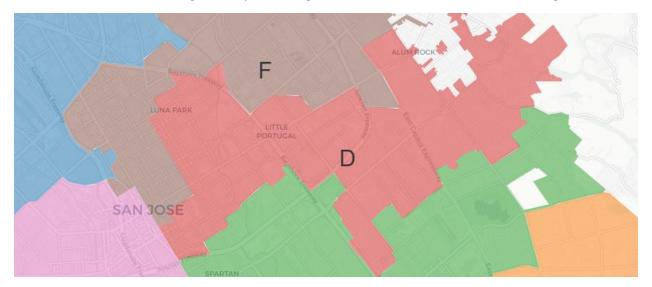
AB849 (2019) requires districts to be compact and contiguous and it requires communities of interest (COI) to be kept together.

All of the redistricting seems to be focused on racial division and grabbing shiny objects, such as SAP, BART stations, the airports and Diridon because it's next to Google now.

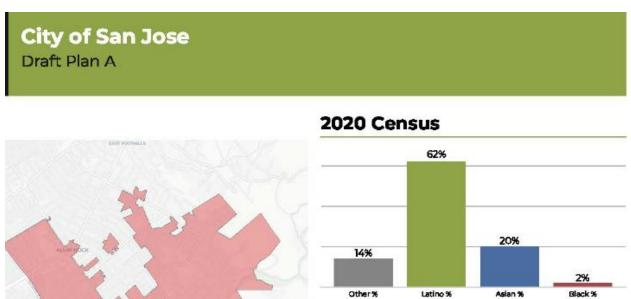
Look at the proposed three draft maps that the commission has drawn.

https://sanjose.legistar.com/LegislationDetail.aspx?ID=5163026&GUID=45775C6C-C1A0-4961-8229-5E95B5D4BAA1

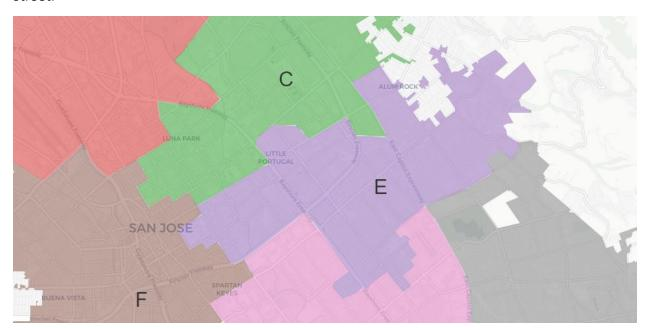
Look at Plan A with it's carving out of specific neighborhoods in District D. This is not contiguous.



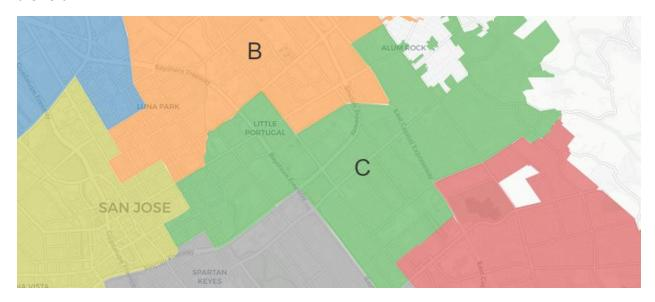
Look at the racial breakdown (below) for area D on Plan A. San Jose is 38% Asian, 31% Hispanic, 24% White & 3% Black. Throughout the report, the category of White does not exist. All data in the presentation by the San Jose Redistricting Commission only shows Latino, Asian, Black and Other. Whites are not mentioned in any of the racial data profiles.



Look at Plan B – Why is the north section of District E carved out and replaced with my area in downtown. This separates my neighborhood from our close ties on the Northside across Santa Clara Street.



Look at Plan C – They carved out the north section of District C and alienated my neighborhood from San Jose State. Instead, they could have drawn District B to continue into downtown and fill in District C on the north.



From my viewpoint, the residents have not been sufficiently involved in the process. It is being controlled by groups of non-profits and the main priority for drawing district boundaries seems to be race & grabbing valuable properties. The neighborhood associations and their historical community involvement do not seem to be a priority.

Look at the Community of Interest testimonies that have been submitted.

https://www.sanjoseca.gov/your-government/appointees/city-clerk/redistricting-2020/redistricting-2020-submitted-applications

5 of them are from L.E.A.D. Filipino non-profit in San Jose

2 of them are from a Korean American non-profit

2 are from Filipino residents from D3

1 is from a Japanese resident in D4

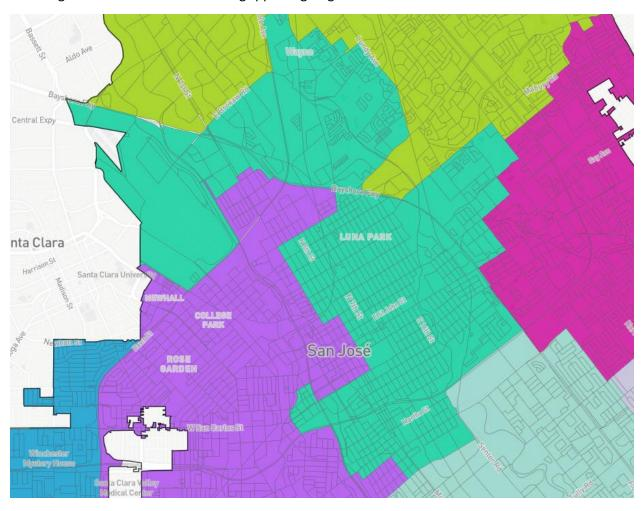
1 is from D4 Penitencia Neighborhood Association who is a Commission member

One of the testimonies doesn't even have the name filled in on the scripted letter!

L.E.A.D Filipino San José based non-profit organization September 11, 2021 Good afternoon members of the Redistricting Commission. My name is \_\_\_\_\_ and I am from LEAD Filipino, a local nonprofit organization based in San José. We are focused on advancing civic participation and civil rights within the Filipino/a/x American and broader communities

Where is the voice of the residents in San Jose? Where is the diversity of outreach? We had one community outreach meeting for D3 on Sept. 11 (which I didn't know about). But the D3 commission rep was not there because she had resigned. We don't currently have a rep for D3.

Yesterday, a new map was submitted by the Asian Law Alliance, NAACP, La Raza, Latino Leadership Alliance, South Bay Labor Council & Silicon Valley Rising. One of their stated priorities was to create an "Eastern downtown district with a Hispanic plurality". Look at the carving out to keep the Berryessa Flea Market, SAP and the area by Google while creating the "Hispanic plurality". The districts are required to be contiguous & not based on selecting appealing targets.




Redistricting Partners (based in Sacramento) is the company who are managing the redistricting for San Jose. This is the bio for their staff line-drawer. He was previously focused on increasing voting power for minority communities in L.A County. Everything about the redistricting process is racially-based, even though the minorities in San Jose are Whites and Blacks, the outreach and input seem to be focused on Hispanics and Asians.

### **Daniel Lopez**

A staff line-drawer and project manager for Redistricting Partners, Lopez has experience in redistricting going back to 2011. In that redistricting cycle, Lopez was tracking the Los Angeles City and L.A. County redistricting processes, conducting analysis and drawing out different mapping scenarios with the goal of increasing the voting power of minority communities.

San Jose is becoming more and more divisive and segregating in its approach, constantly forcing people to take sides.

# Redistricting



To: Peralez, Raul <Raul.Peralez@sanjoseca.gov>; redistricting@sanjoseca.gov>; Ramos, Christina M <christina.m.ramos@sanjoseca.gov>

1 attachments (16 KB) redistricting 101321.docx;

[External Email]

Please review and add my attached letter of concern to "the letters from the public".

We are hoping we can get a new D3 representative on the commision soon so our concerns are considered? and minimally maps that clearly outline the changes in advance of the upcoming Council review? (existing vs proposed would be ideal).

I think the whole process could use some additional community awareness outreach?

Thanks' Tod

Dear Raul Peralez and Redistricting Commission,

We recently have seen the proposed redistricting maps. These maps are very difficult to decipher as only some streets are identified and the light gray color makes them difficult to read. Also, neighborhoods are not identified. It would also make it much clearer if there was on overlay showing existing vs proposed. We would appreciate these enhancements ASAP rather than waiting until it is up for council review. These should be distributed well in advance of finalization including community outreach to minimally the neighborhoods that will be broken up or moved into a different district. Actually, from the beginning and at every step, the City should provide more communication and make all residents more aware of the process (as we only stumbled on these maps through a diligent neighbor).

Of all the districts, the downtown core in District 3 has the greatest impact on the surrounding neighborhoods/communities. To separate an adjacent neighborhood from the downtown would severely reduce input into downtown development. The committee should start with the downtown core and include all adjacent neighborhoods as the downtown development will impact them the most and these neighborhoods should have the most input.

It also appears that the small Vendome neighborhood is carved out of District 3. Upon reviewing your guidelines we see "In any redistricting, the Council shall make the Districts as nearly equal in population as may be practicable, and may, in establishing the boundaries of the Districts, give consideration to (a) natural boundaries, street lines and/or City boundaries; (b) geography; (c) cohesiveness, contiguity, integrity and compactness of territory; and (d) community of interests within each District." This would seem to be the SR87 freeway and Guadalupe River and Park that clearly divides the Vendome from the Rosegarden. If correct, this would also separate us from the neighboring Hensley and Japantown neighborhoods (which share the same concerns and issues) and the previous mentioned downtown core in general. We are also hearing concerns that Japantown will be divided into three districts and that Naglee Park will be moved into another district, all which might be of concern and seem strange.

Conspiracy theories are starting to fly with some saying that vocal neighborhoods are being broken up or that the Urban Villages are being separated into different districts, etc. We hope that this is not the case.

Please provide improved maps and reconsider your draft redistricting proposals to address these concerns.

Thank you,

Tod Williams Vendome

## Fw: redistricting

### Agendadesk < Agendadesk@sanjoseca.gov >

Wed 10/13/2021 2:29 PM

To: Rules and Open Government Committee Agendas <rulescommitteeagenda@sanjoseca.gov>

From: City Clerk <city.clerk@sanjoseca.gov> Sent: Wednesday, October 13, 2021 2:11 PM To: Agendadesk < Agendadesk@sanjoseca.gov>

Subject: Fw: redistricting

### Office of the City Clerk | City of San José

200 E. Santa Clara St., Tower 14<sup>th</sup> Floor San Jose, CA 95113

Main: 408-535-1260 Fax: 408-292-6207

How is our service? Please take our short survey.

From: Suzanne Morrone <

Sent: Wednesday, October 13, 2021 1:34 PM To: City Clerk <city.clerk@sanjoseca.gov>

Subject: redistricting

[External Email]

I oppose moving the neighborhoods identified as Naglee Park, Julian St. James, Northside, Japantown, and Hensley Historic district out of what is currently D3 and into a district that extends to the east foothills.

We aren't a suburban area here, and our concerns and needs are different from those of East San Jose.

A big element that seems to be overlooked all the time is that we have invested our lives living in old houses, in appreciating and hoping to preserve the historical aspects of our area, and we make many sacrifices to live here. Traffic, parking, schools, homelessness, drugs, gangs, crime, air traffic, all of our problems are urban problems and need to be represented by a council member who has her total focus on our specific needs.

I strongly oppose changing the district from what it is.

Respectfully, Suzanne Morrone

# FW: Re-districting feedback

Taber, Toni <toni.taber@sanjoseca.gov>

Wed 10/13/2021 7:06 PM

To: Roche, Megan < megan.roche@sanjoseca.gov>

Toni J. Taber, CMC **City Clerk** City of San Jose 200 E Santa Clara Street San José, CA 95113 408-535-1260

From: sayanan sivaraman <

Sent: Tuesday, October 12, 2021 10:35 PM To: Taber, Toni <toni.taber@sanjoseca.gov>

Subject: Re-districting feedback

You don't often get email from		Learn why this is important
--------------------------------	--	-----------------------------

[External Email]

#### Hello Toni Taber:

I've looked through some of the draft redistricting maps on the City of San Jose's website, and would like to provide some feedback.

On readability, the maps are quite difficult to read in pdf format, for example this one. It would be easier for the reader if the maps were an Overlay on a digital map, for example OpenStreetView or GoogleMaps.

Specific to the redrawn districts themselves, I am concerned that Draft B and Draft C are splitting the Japantown neighborhood, placing sections across multiple districts. Currently all of Japantown lies within District 3; this placement helps the community cohesively advocate to our City Councilman, as well as working closely with other City agencies, including SJPD and the Parks Department.

Splitting Japantown across multiple districts would attack the community's cohesion, and dilute the community's vote. I advocate keeping Japantown intact in the redistricting process.

Best regards,

Sayanan Sivaraman, PhD

## FW: Keep FWBT together

Taber, Toni <toni.taber@sanjoseca.gov>

Wed 10/13/2021 7:09 PM

To: Roche, Megan < megan.roche@sanjoseca.gov>

Toni J. Taber, CMC **City Clerk** City of San Jose 200 E Santa Clara Street San José, CA 95113 408-535-1260

From:

Sent: Wednesday, October 13, 2021 3:39 PM

To: Taber, Toni <toni.taber@sanjoseca.gov>

Cc: Peralez, Raul <Raul.Peralez@sanjoseca.gov>; RC1 <RC1@sanjoseca.gov>; RC10 <RC10@sanjoseca.gov>; RC2 <RC2@sanjoseca.gov>; RC4 <RC4@sanjoseca.gov>; RC5 <RC5@sanjoseca.gov>; RC6 <RC6@sanjoseca.gov>; RC7 <RC7@sanjoseca.gov>; RC8 <RC8@sanjoseca.gov>; RC9 <RC9@sanjoseca.gov>; 'Terry Christensen'

Subject: Keep FWBT together

[External Email]

Hello Redistricting Commissioners,

I support what Terry Christensen conveyed in his email to you. Please allow me to relate some additional history about the Five Wounds/Brookwood Terrace SNI Area. I was a member of the Five Wounds/Brookwood Terrace Neighborhood Action Coalition when SNI was an active and effective initiative in San José.

In the 1980s, when Caltrans was creating their plans for a widened Hwy 101 through what would later be designated as the Five Wounds/Brookwood Terrace SNI Area, Caltrans was planning to take Hwy 101 over E Santa Clara Street/Alum Rock Ave instead of maintaining Hwy 101 under ESC/AR as it had been since the original freeway overpass was constructed in 1946. And the new configuration would have sound walls on each side of the new overpass. Well, the neighborhood had a serious problem with this proposed configuration and made their feelings known in public meetings. Will Kempton was the project manager for the freeway widening; he would later head Caltrans.

Working with Kempton, the community pressed Caltrans to re-engineer the interchange to keep Hwy 101 under E Santa Clara St/Alum Rock Ave. What was at first considered cost prohibitive became cost-effective. That is, what was supposed to cost \$16 million to keep Hwy 101 under ESC/AR ended up costing just \$2 million. With just a little engineering ingenuity. What those \$2 million bought was a community that continues to this day as a community. A community without a noisy aerial freeway with monolithic sound walls cutting it in two and blocking views of the iconic Five Wounds Portuguese National Church from the east.

So I too request that you keep the neighborhoods in the Five Wounds/Brookwood Terrace SNI Area together and in District 3.

Kind regards, Davide Vieira

From: Terry Christensen <

Sent: Tuesday, October 12, 2021 3:49 PM To: Taber, Toni < toni.taber@sanjoseca.gov >

Cc: Raul Peralez <raul.peralez@sanjoseca.gov; RC1@sanjoseca.gov; RC10@sanjoseca.gov; RC2@sanjoseca.gov; RC4@sanjoseca.gov; RC5@sanjoseca.gov; RC6@sanjoseca.gov; RC7@sanjoseca.gov; RC8@sanjoseca.gov;

RC9@sanjoseca.gov

Subject: Keep FWBT Whole; Don't Split Business Districts

Redistricting Commissioners,

A note on two problems with the ABC draft maps:

- 1. Please DO NOT split the Five Wounds/Brookwood Terrace (FWBT) neighborhoods into two districts (3 and 5). (See the COI I submitted for FWBT.) These neighborhoods have worked together constructively since 2001 when the City created the Strong Neighborhoods Initiative and with CommUniverCity beginning in 2006. With CommUniverCity's help, residents developed a sophisticated master plan for the area. In 2013, the City of San Jose adopted that plan as the first four official urban villages under the 2011 General Plan. Among the on-going projects that affect the area and on which residents continue to work are planning for the Little Portugal BART station at N. 28th Street and the Five Wounds Trail which runs from Story Road to Highway 101. Residents have organized as BART Transit Village Advocates to plan for development around the station and as Friends of Five Wounds Trail (FFWT) to advocate for the trail (see <a href="www.fivewoundstrail.org">www.fivewoundstrail.org</a>).
- 2. Do not split the businesses along S. First Street, E. Santa Clara Street and Alum Rock Avenue into two districts. I served on the 2000 Redistricting Commission and we ran into this problem on Alum Rock Avenue between US-101 and King Road and the area of Little Portugal north of Alum Rock was being shifted into District 3. We solved the problem by keeping just the businesses fronting on the north side of Alum Rock Avenue in D5 along with those on the south side. You need to look at all the major streets in all districts to avoid such a split.

Thanks for your consideration and your work.

Terry Christensen CommUniverCity and **Professor Emeritus** San Jose State University

#### FW: Redistricting

Taber, Toni <toni.taber@sanjoseca.gov>

Wed 10/13/2021 7:09 PM

To: Roche, Megan < megan.roche@sanjoseca.gov>

1 attachments (16 KB) redistricting 101321.docx;

Toni J. Taber, CMC **City Clerk** City of San Jose 200 E Santa Clara Street San José, CA 95113 408-535-1260

From: Tod <

Sent: Wednesday, October 13, 2021 3:26 PM To: Taber, Toni <toni.taber@sanjoseca.gov>

Subject: Fwd: Redistricting

You don't often get email from Learn why this is important

[External Email]

Sent from my iPhone

Begin forwarded message:

From: Tod <

Date: October 13, 2021 at 12:34:36 PM PDT

To: "Peralez, Raul" < <a href="mailto:Raul.Peralez@sanjoseca.gov">Raul.Peralez@sanjoseca.gov</a>>, redistricting < <a href="mailto:redistricting@sanjoseca.gov">redistricting@sanjoseca.gov</a>>,

**Subject: Redistricting** 

Please review and add my attached letter of concern to "the letters from the public".

We are hoping we can get a new D3 representative on the commision soon so our concerns are considered? and minimally maps that clearly outline the changes in advance of the upcoming Council review? (existing vs proposed would be ideal).

I think the whole process could use some additional community awareness outreach?

Thanks'

Tod

Dear Raul Peralez and Redistricting Commission,

We recently have seen the proposed redistricting maps. These maps are very difficult to decipher as only some streets are identified and the light gray color makes them difficult to read. Also, neighborhoods are not identified. It would also make it much clearer if there was on overlay showing existing vs proposed. We would appreciate these enhancements ASAP rather than waiting until it is up for council review. These should be distributed well in advance of finalization including community outreach to minimally the neighborhoods that will be broken up or moved into a different district. Actually, from the beginning and at every step, the City should provide more communication and make all residents more aware of the process (as we only stumbled on these maps through a diligent neighbor).

Of all the districts, the downtown core in District 3 has the greatest impact on the surrounding neighborhoods/communities. To separate an adjacent neighborhood from the downtown would severely reduce input into downtown development. The committee should start with the downtown core and include all adjacent neighborhoods as the downtown development will impact them the most and these neighborhoods should have the most input.

It also appears that the small Vendome neighborhood is carved out of District 3. Upon reviewing your guidelines we see "In any redistricting, the Council shall make the Districts as nearly equal in population as may be practicable, and may, in establishing the boundaries of the Districts, give consideration to (a) natural boundaries, street lines and/or City boundaries; (b) geography; (c) cohesiveness, contiguity, integrity and compactness of territory; and (d) community of interests within each District." This would seem to be the SR87 freeway and Guadalupe River and Park that clearly divides the Vendome from the Rosegarden. If correct, this would also separate us from the neighboring Hensley and Japantown neighborhoods (which share the same concerns and issues) and the previous mentioned downtown core in general. We are also hearing concerns that Japantown will be divided into three districts and that Naglee Park will be moved into another district, all which might be of concern and seem strange.

Conspiracy theories are starting to fly with some saying that vocal neighborhoods are being broken up or that the Urban Villages are being separated into different districts, etc. We hope that this is not the case.

Please provide improved maps and reconsider your draft redistricting proposals to address these concerns.

Thank you,

Tod Williams Vendome

#### Fw: Redistricting – Draft Map Review – D3 input

City Clerk < city.clerk@sanjoseca.gov>

Thu 10/14/2021 9:28 AM

To: Roche, Megan < megan.roche@sanjoseca.gov>

#### Office of the City Clerk | City of San José

200 E. Santa Clara St., Tower 14<sup>th</sup> Floor

San Jose, CA 95113 Main: 408-535-1260 Fax: 408-292-6207

How is our service? Please take our short survey.

From: richard <

Sent: Wednesday, October 13, 2021 3:30 PM

To: redistricting <redistricting@sanjoseca.gov>; City Clerk <city.clerk@sanjoseca.gov>

Subject: Redistricting - Draft Map Review - D3 input

Some people who received this message don't often get email from

Learn why this is

**important** 

[External Email]

Please consider this Community of Interest Testimony.

Downtown is the cultural, business, government, and academic center of the city. Neighborhoods such as Naglee Park, Northside, and Japantown are part of the downtown not because of an arbitrary geographic boundary, but because all have common goals which cannot be achieved with disparate representation. We are essentially focused on 1) managing the mix of auto, public transit, bicycle, and pedestrian travel through our neighborhoods, 2) housing many faculty and staff from SJSU as well as city staff, 3) and being integrated with the cultural assets of the city. These are not suburban neighborhoods but are part of the core of the city where we are integrated into these economic and cultural assets. This is one narrative that requires one voice to be successful.

Richard B. Ajluni

Fwd: Redistricting - Draft Map Review - D3

Gary Lopiccolo <

Wed 10/13/2021 7:23 PM

To: redistricting <redistricting@sanjoseca.gov>

You don't often get email from Learn why this is important

[External Email]

email address correction

Begin forwarded message:

From: Gary Lopiccolo <

**Subject: Redistricting - Draft Map Review - D3** 

Date: October 13, 2021 at 7:17:30 PM PDT

To: redistricting@sanjosaca.gov, city.clerk@sanjoseca.gov, rc3@sanjoseca.gov, Raul

Peralez < raul.peralez@sanjoseca.gov >, sam.liccardo@sanjoseca.gov

To Whom is May Concern,

I want to make my voice heard with regards to the current proposed redistricting maps that I have seen, Commission Draft Plans A, B and C. As 65 year old second generation San Josian, 30 year home owning resident of Nagle Park.

Firstly, I understand that the Commissioner for D3 quit and has not been replaced therefore there is no one speaking on our behalf. This is a travesty and needs to be rectified ASAP. In the mean time the interest groups are picking and choosing what they want to fortify their interests with no one defending the current D3 and specifically Nagle Park which falls within D3. We are not pawns and deserve better.

Secondly, we are far more closely aligned with SJSU, Down Town and Japan Town than we are with Alum Rock and the foothills. Our interests and activities move through SJSU into Down Town and Japan Town, which is closely align with our interests. Alum Rock has completely different concerns being on the edge of the city and into the open spaces, than we do where everyday what happens at SJSU effect Nagle Park. Just look at the parking restrictions throughout our neighborhood and it's obvious that SJSU touches our lives. And it's more than parking, we support events at SJSU, where you would find a large percentage of Nagle Part residents at many events on the campus, Concert Series for one. As for Down Town, we are more likely to walk or bike to events Down Town, Music in the Park, SJ Jazz, where many of my neighbors volunteer as well as attend the event. I would guess that the percentage of people from the East foothills is far lower than the current D3 residents. Also, Japan Town, we share many of the same concerns as Japan Town, traffic, public transit, parking which we would not have in common with the Eastern foothills.

Nagle Park and the current D3 are Down Town centric, we are a solid voting block and politically active, (we even take care of the freeway off ramps with our own funds). We walk to events Down Town and at SJSU. We are invested in what happens Down Town and SJSU as well as with our friends in the Japan Town area. Putting us into a political block that I am 100% sure has somewhat different political interests than ours diminishes what we mean to this city. I am not denigrating the East Side/Alum Rock area, they have different prioritize that us, that's all.

We should stay close to the district we have now! Draft Plans A, B and C all DECREASE POLITICAL DIVERSITY, what is the point of that? Are the decision makers aware of this? How or why would anyone let something like that happen? I thought we were enlightened Californians. I have tried to avoid the term, "Gerrymandering" but decreasing diversity smacks at the essence of Gerrymandering.

I also saw one alternate map <a href="https://districtr.org/edit/62525?event=san\_jose">https://districtr.org/edit/62525?event=san\_jose</a> that I feel is much more reflective of what and where we are.

Any feedback is welcome.

Sincerely, Gary Lopiccolo

#### Redistricting - District 3 Community Input

Jose Posadas <

Wed 10/13/2021 7:32 PM

To: redistricting <redistricting@sanjoseca.gov>; City Clerk <city.clerk@sanjoseca.gov>

Some people who received this message don't often get email from Learn why this is important

[External Email]

#### Dear San Jose Redistricting Commission

As a resident of District 3, I have lived in my Northside neighborhood since I immigrated at the age of 3 from Mexico. That longevity, I believe, gives me a special appreciation for the issues and concerns of not just my neighborhood but many other neighborhoods in the greater downtown area.

As a teen growing up, I became familiar with many areas of the greater downtown area by virtue of cycling, on a now vintage Schwinn banana-seat bike, from one end to the other, from the campus and sports fields of San Jose State University (SJSU), to the airport North of First Street. I frequented the neighborhoods along the Guadalupe River and Coyote Creek in addition to East Santa Clara Street that continues to serve as the spine that connects downtown to San Jose East, West, North and South.

As I grew older and more engaged in my city, I became fully aware that the issues and concerns of one neighborhood invariably impacted adjacent neighborhoods. Thus, any proposed solutions to these problems needed to incorporate the active participation of neighboring residents and other stakeholders. To that end in the 2000s the City began a more concerted effort at problem-solving known as the Strong Neighborhoods Initiative (SNI). SNI gathered neighborhood leaders together, had them work alongside of City department staff and built a relationship among the many District 3 neighborhoods that continues to exist to this day.

Any attempt to pull these neighborhoods apart, these Communities of Interest, into various other council districts would be detrimental to the viability of the neighborhoods who coalesced as unified neighborhood associations which is ultimately the legacy of SNI. All of the current greater downtown neighborhood communities therefore should remain within Council District 3.

The issues that we share in common are issues that are a product of the geographical characteristics of the greater downtown area. The San Jose Norman Mineta Airport impacts the neighborhoods to the north along North 1st Street, SJSU impacts the neighborhoods in the downtown core as well as those south of Highway 280, Five Wounds Catholic Church serves the Latino and Portuguese immigrants along East Santa Clara St and the Guadalupe River Park & Gardens, the SAP Arena (home to the San Jose Sharks) and proposed Google Village located west of the downtown business district continues to impact those older neighborhoods that have a history of calling upon City Hall, and their Council member, to work to resolve problems affecting their communities.

I have submitted a proposed boundary map for District 3 that is titled "District 3 proposed boundaries 106K ID: 63122". This rendering represents a population of a little over 106,000 residents and includes the Northside neighborhood which is the oldest neighborhood association in San Jose.

I call upon the Redistricting Commission to endeavor to keep District 3 intact and to include additional streets to the west and east of the greater downtown area as represented in Map ID: 63122.

Respectfully,

Jose Posadas, Northside and District Three resident

#### Redistricting - Public Input - D3 - Map Review Oct. 14 meeting

Cheryl <

Wed 10/13/2021 7:41 PM

To: redistricting <redistricting@sanjoseca.gov>; Taber, Toni <toni.taber@sanjoseca.gov>

[External Email]

Hi,

During tomorrow's Redistricting meeting (on Oct. 14) would someone on the committee please explain what goes into the decision making for how the new maps are drawn? I understand that the D4 population has grown significantly. So, a district shift needs to be made around D4. It looks like the efforts to keep the Penitencia neighborhood in D4 has been driving some of the decision making. And there has been some carving in and out over by Alum Rock. And there are decisions being made based on racial profiling. Aside from that, would someone please explain the overall driving factors that go into creating the maps?

We don't have a commission rep in D3. Yet D3 is the most impacted by the proposed maps! Downtown is basically being dismantled along with all of our Communities of Interest!

It's unconscionable that D3 does not have any representation during the most crucial part of the process. And the one outreach meeting that was held for D3 did not have a rep present.

The commission placed another three proposed maps on their website this afternoon. How is anyone in our district supposed to know this when we don't have a rep? Our district is working in the dark here! Most all the input that I see for the Community of Interest Testimony is from non-profits and one of the commission members.

The commission was formed in January 2021. Why don't the residents know what's happening until now? Wasn't it a red flag to the commission when there was a lack of attendance at the meetings and essentially no input from the residents? The maps will soon be ready to go to Council and we are just finding out that our neighborhood is proposed to be redistricted to the Eastside. And depending on which map is chosen, Naglee Park may be alienated from most of the downtown neighborhoods.

Please take some time in tomorrow's meeting to discuss the decision making process for the proposed district boundaries.

Thank you, Cheryl

#### Public Comment on October 13 Draft Maps

Greg Ripa <

Wed 10/13/2021 8:46 PM

To: redistricting < redistricting@sanjoseca.gov>

[External Email]

To the Redistricting Commission:

On October 13, the redistricting consultants released the latest version of the redistricting plans C2, C3, and C4 (and as of this writing on the evening of October 13, Plan C2 and C3 are the same). Overall, the previously released and recently released plans are still not acceptable.

The City Council gave the following guidance about redistricting:

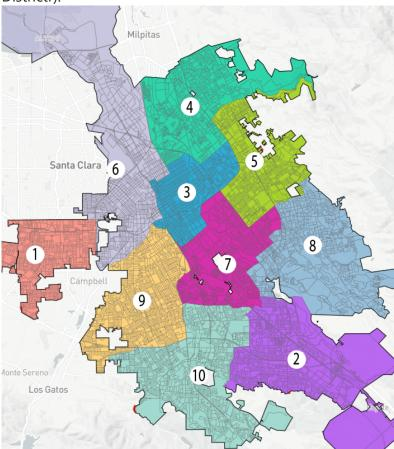
- 1. Comply with all applicable laws, including the avoidance of gerrymandering.
- 2. Equalize the population count in each District within 10%.
- 3. Where boundaries meet charter requirements, maintain continuity of existing Council Districts as much as possible.
- 4. Minimize the dilution of votes, and avoid the fragmentation or the over compaction of ethnic communities.
- 5. Maintain cohesive neighborhoods within Districts and, where possible, keep neighborhood associations within a single District.
- 6. Avoid unseating current City Council members.
- 7. To the extent possible, recognize the importance of parks and public facilities in Districts.
- 8. Where possible, do not divide school districts between separate Council Districts.
- 9. To the extent possible, provide income diversity within Districts.
- 10. Strive to balance District interests with City-wide interests, but not at the expense or exclusion of individual Districts.

Prior to the most recent plans being released, the consultants also released Plans A, B, and C. After those plans were released, more guidance was given to the consultants and additional information about communities of interest were provided on the Districtr website so that the consultants could create plans that better reflect the communities of interest and the Council guidance.

However, all of the plans (both the original plans and the most recent released plans) continue to fall short of the Council guidance specifically with regards to principle 1 gerrymandering, principle 3 continuity of districts, principle 5 cohesive neighborhoods, and the idea of keeping together communities of interest.

For example, Plan C3 divides downtown between 4 council districts and even divides San Jose State itself, which would reside in 2 council districts. Similarly, Plan C4 divides downtown between 2 council districts. This not only divides a community of interest (as evidenced by a dozen or more community of interest maps on Districtr) but also divides the center of a current council district. In Plan C3, north Willow Glen is similarly split between two council districts. In Plan C4, districts 2, 3, 4, and 10 have the appearance of gerrymandering and the Washington Guadalupe neighborhood is split between 2 to 3 council districts. San Jose's Citizen Voting Age Population is about 33% Asian and 25% Latinx so the number of districts should ideally correspond to these percentages so that a district could potentially elect someone of their race to the City Council; Plan C3 provides 4 districts with a majority of the citizen voting age population that is Asian and also provides 1 district with a majority of the citizen voting age population that is Latinx, which does not correspond to the overall city population percentages, and Plan C4 provides 3 districts with a majority of the citizen voting age population that is Asian and also provides 2 districts with a majority of the citizen voting age population that is Latinx, which does correspond to the overall city population percentages.

Instead, I would endorse the following Council District map found on Districtr, which I feel better embodies the Council guidance and the idea of keeping together communities of interest and also corresponding the overall citizen voting age population to the number of districts. Here is the map link: <a href="https://districtr.org/plan/63714">https://districtr.org/plan/63714</a> and below is a map showing the current council district numbers (which, unfortunately, does not exactly correspond to the district numbers in the linked map on Districtr).



- District 1 remains roughly as it is with the addition of Santana Row.
- District 2 remains roughly as it is with additions and subtractions of areas to provide for population balance (such as subtracting the area north of Coyote Dr but adding the area west of Snell, south of 280, east of the creek, and north of the hills).
- District 3 continues to serve the downtown core and the area south of 280 opposite downtown along with the new addition of more eastside/ Mayfair/ Little Portugal residents.
  - This would be a majority Latinx district.
- District 4 would split at 880 which would keep the Berryessa neighborhood together (roughly as it is today) and keep the North San Jose and Alviso neighborhoods together (albeit in a different

district).

- This would be a majority Asian district.
- District 5 remains roughly as it is with additions and subtractions of areas to provide for population balance and to allow for the majority Latinx district 3.
  - This would be a majority Latinx district.
- District 6 would split between Willow Glen and the northern and western portions of the current district.
  - This would keep Willow Glen together and keep the Rose Garden and other neighborhoods together.
  - The new District 6 would encompass Alviso, north San Jose, SJC, the Rose garden, through Pamlar. This district would have many higher residential density areas, transit oriented areas, threshold vehicle miles traveled (VMT) areas per San Jose VMT per capita analysis (https://www.sanjoseca.gov/home/showpublisheddocument/28473/636691896063170000 ), and industrial areas as opposed to the Willow Glen portion of the current district.
  - o Due to the aforementioned attributes, it makes sense to keep these areas together as one district (North San Jose, Bascom Urban Village, San Carlos Urban Village, Midtown, Downtown West, etc).
- District 7 remains roughly as it is with additions and subtractions of areas to provide for population balance.
  - This would be a majority Asian population, most likely Vietnamese with the Little Saigon area within the district boundaries.
- District 8 remains roughly as it is with additions and subtractions of areas to provide for population balance.
  - This would be a majority Asian district.
- District 9 continues to keep most of the Cambrian area but other outer neighborhoods (such as the Pearl Ave corridor) are switched to other districts to provide for population balance.
  - The greater Cambrian area is combined with the greater Willow Glen area so that each of those two areas are kept together and not split between districts.
  - The generally lower residential density and higher VMT (large swaths of average, mitigatable, and immitigatable) areas as opposed to the northern reaches of the current district 6 means that the Cambrian and Willow Glen areas make sense as one district.
- District 10 now has the entirety of the Blossom Hill corridor and also some other additions and subtractions of areas to provide for population balance.

Note that none of the districts shown in this map appear gerrymandered; the district boundaries generally use freeways, expressways, other major roadways, creeks and rivers, etc.; most council districts remain the same (and the ones with splits and recombinations still keep neighborhoods and communities of interest together even if in a "new" district); neighborhoods and communities of interest better remain together as compared to the released plans, and there would be 3 majority Asian districts and 2 majority Latinx districts which roughly correspond to the overall citywide citizen voting age population.

Overall, in general, I feel like the released plans do not follow council guidance and the idea to keep communities of interest together. I also feel like the linked plan (https://districtr.org/plan/63714) does a better job at following council guidance and keeping communities of interest together, as well as having the number of districts correspond to the overall citywide citizen voting age population. Thus, I urge you to reject the consultant's released plans and give guidance to the consultants to move forward with and edit, as needed, the previously linked Districtr plan.

Thank you, Greg

#### **COI** Written Testimony

Gary Lopiccolo < Wed 10/13/2021 8:54 PM	
To: redistricting < redistricting@sanjoseca.gov>	
You don't often get email from	Learn why this is important
[External Email]	

Please also post this as a COI written testimony.

To Whom is May Concern,

I want to make my voice heard with regards to the current proposed redistricting maps that I have seen, Commission Draft Plans A, B and C. As 65 year old second generation San Josian, 30 year home owning resident of Nagle Park.

Firstly, I understand that the Commissioner for D3 guit and has not been replaced therefore there is no one speaking on our behalf. This is a travesty and needs to be rectified ASAP. In the mean time the interest groups are picking and choosing what they want to fortify their interests with no one defending the current D3 and specifically Nagle Park which falls within D3. We are not pawns and deserve better.

Secondly, we are far more closely aligned with SJSU, Down Town and Japan Town than we are with Alum Rock and the foothills. Our interests and activities move through SJSU into Down Town and Japan Town, which is closely align with our interests. Alum Rock has completely different concerns being on the edge of the city and into the open spaces, than we do where everyday what happens at SJSU effect Nagle Park. Just look at the parking restrictions throughout our neighborhood and it's obvious that SJSU touches our lives. And it's more than parking, we support events at SJSU, where you would find a large percentage of Nagle Part residents at many events on the campus, Concert Series for one. As for Down Town, we are more likely to walk or bike to events Down Town, Music in the Park, SJ Jazz, where many of my neighbors volunteer as well as attend the event. I would guess that the percentage of people from the East foothills is far lower than the current D3 residents. Also, Japan Town, we share many of the same concerns as Japan Town, traffic, public transit, parking which we would not have in common with the Eastern foothills.

Nagle Park and the current D3 are Down Town centric, we are a solid voting block and politically active, (we even take care of the freeway off ramps with our own funds). We walk to events Down Town and at SJSU. We are invested in what happens Down Town and SJSU as well as with our friends in the Japan Town area. Putting us into a political block that I am 100% sure has somewhat different political interests than ours diminishes what we mean to this city. I am not denigrating the East Side/Alum Rock area, they have different prioritize that us, that's all.

We should stay close to the district we have now! Draft Plans A, B and C all DECREASE POLITICAL DIVERSITY, what is the point of that? Are the decision makers aware of this? How or why would anyone let something like that happen? I thought we were enlightened Californians. I have tried to avoid the term, "Gerrymandering" but decreasing diversity smacks at the essence of Gerrymandering.

I also saw one alternate map <a href="https://districtr.org/edit/62525?event=san\_jose">https://districtr.org/edit/62525?event=san\_jose</a> that I feel is much more reflective of what and where we are.

Any feedback is welcome.

Sincerely, Gary Lopiccolo

#### D3 Community of Interest Written Testimony

Cheryl < Wed 10/13/2021 11:03 PM

To: redistricting <redistricting@sanjoseca.gov>; Taber, Toni <toni.taber@sanjoseca.gov>; Cheryl Lubow

[External Email]

#### Good evening.

I recently learned that there is no commissioner from D 3 on the redistricting Board. That must explain why the initial three maps from the commission are decimating D 3 and tearing apart Communities of Interest in Downtown San Jose that are decades old.

I have lived in downtown San Jose for over 20 years, and I thoroughly enjoy the city and try to spend my money locally. The vast majority of my wandering takes me downtown, where I meet my neighbors at restaurants, at the Jazz Festival, at City Lights Theater or the Stage. We go downtown, not to the foothills, where the Redistricting Commission is now trying to move us. Our neighborhood email list has members from Naglee Park, Japantown, Hensley, Northside, the Vendome, Spartan Keyes, the University--because we all share the same interests and concerns, which is reinforced by overlapping Nextdoor groups, and multiple Facebook Groups. We connect with Japantown with CERT exercises. We connect with Northside, our neighbors across Santa Clara Street, with concerns about housing at the old hospital site, and the major concerns about traffic and mayhem associated with the week of Cinco de Mayo, which impacts us so much that the new police chief had a zoom meeting with both neighborhoods to learn how he could help us cope with the disruptions the week brings. We connect with The Historic Hensley District through our shared passion for older homes. And the University--we walk through it, we go to the gym, we work with them on issues concerning the fraternities and sororities that border our neighborhood, and we attend events--the recent Silicon Valley Symphony event on the Campus was attended by scores of neighbors. We have worked together for years to make Downtown San Jose a vibrant and thriving City, and it just does not make any sense that these alliances are being ripped apart.

Are we victims of our own success? Have we become a strong voice, and so become a political force that is too vocal? Maybe that's why each of the maps have some of these incredible oversights--splitting the University between districts, cutting up Japantown, dividing Northside into multiple districts, cutting Naglee Park itself into two separate districts -- I repeat, it does not make any sense, especially since no other district has been manipulated as egregiously.

Or maybe, since we don't have a district commissioner on the Board, we are just fair game.

However, the bottom line is-no matter why this is happening, it needs to be corrected before it becomes final. Please review the maps and redraw the boundaries.

Thank you for your consideration. Cheryl Lubow

#### Redistricting – Draft Map Review – D3 input

Cheryl <

Wed 10/13/2021 11:05 PM

To: redistricting <redistricting@sanjoseca.gov>; Taber, Toni <toni.taber@sanjoseca.gov>

[External Email]

#### Good evening.

I recently learned that there is no commissioner from D 3 on the redistricting Board. That must explain why the initial three maps from the commission are decimating D 3 and tearing apart Communities of Interest in Downtown San Jose that are decades old.

I have lived in downtown San Jose for over 20 years, and I thoroughly enjoy the city and try to spend my money locally. The vast majority of my wandering takes me downtown, where I meet my neighbors at restaurants, at the Jazz Festival, at City Lights Theater or the Stage. We go downtown, not to the foothills, where the Redistricting Commission is now trying to move us. Our neighborhood email list has members from Naglee Park, Japantown, Hensley, Northside, the Vendome, Spartan Keyes, the University--because we all share the same interests and concerns, which is reinforced by overlapping Nextdoor groups, and multiple Facebook Groups. We connect with Japantown with CERT exercises. We connect with Northside, our neighbors across Santa Clara Street, with concerns about housing at the old hospital site, and the major concerns about traffic and mayhem associated with the week of Cinco de Mayo, which impacts us so much that the new police chief had a zoom meeting with both neighborhoods to learn how he could help us cope with the disruptions the week brings. We connect with The Historic Hensley District through our shared passion for older homes. And the University--we walk through it, we go to the gym, we work with them on issues concerning the fraternities and sororities that border our neighborhood, and we attend events--the recent Silicon Valley Symphony event on the Campus was attended by scores of neighbors. We have worked together for years to make Downtown San Jose a vibrant and thriving City, and it just does not make any sense that these alliances are being ripped apart.

Are we victims of our own success? Have we become a strong voice, and so become a political force that is too vocal? Maybe that's why each of the maps have some of these incredible oversights--splitting the University between districts, cutting up Japantown, dividing Northside into multiple districts, cutting Naglee Park itself into two separate districts -- I repeat, it does not make any sense, especially since no other district has been manipulated as egregiously.

Or maybe, since we don't have a district commissioner on the Board, we are just fair game.

However, the bottom line is-no matter why this is happening, it needs to be corrected before it becomes final. Please review the maps and redraw the boundaries.

Thank you for your consideration. Cheryl

### Redistricting - Draft Map Review - Input for Oct. 14 meeting

Cheryl <

Thu 10/14/2021 12:49 AM

To: redistricting <redistricting@sanjoseca.gov>; Taber, Toni <toni.taber@sanjoseca.gov>; Cheryl Lubow

[External Email]

To: Redistricting Commission

This is my feedback on the 3 additional proposed maps that were posted on Oct. 13.

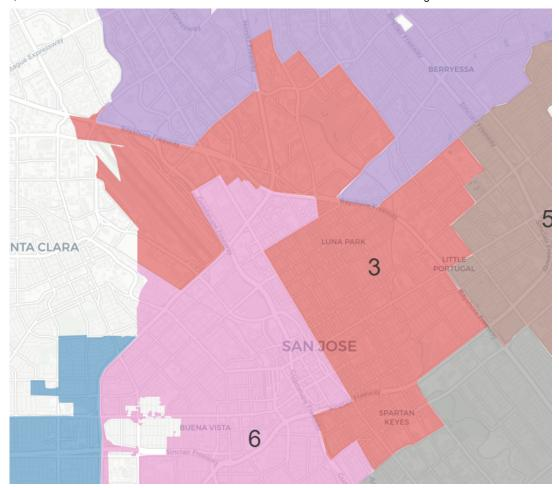
I do not see any difference between Draft Plan C2 and Draft Plan C3.

Why was San Jose State University split into two parts on those maps?

What is the purpose of extending the Eastside across Hwy 101 and splitting Naglee Park off from the rest of downtown?

What is the purpose of carving out the area between 1st and 4th Streets between Empire and Julian?

Draft Plan C4 map has a lot of carve outs and is not compact.



#### Redistricting - Review Draft Map - Input for Oct. 14 meeting

Cheryl <		
Thu 10/14/2021 3:49 AM		
To: redistricting < redistricting@sanjoseca.gov >; Taber, 7 < RC1 < RC1@sanjoseca.gov >; RC5 < RC5@sanjoseca.gov >; RC < RC8@sanjoseca.gov >; RC9 < RC9@sanjoseca.gov >; RC9 < RC9@sanj	RC2 <rc2@sanjoseca.gov>; RC3 <rc3 6 <rc6@sanjoseca.gov>; RC7 <rc7@< th=""><th>@sanjoseca.gov&gt;; RC4</th></rc7@<></rc6@sanjoseca.gov></rc3 </rc2@sanjoseca.gov>	@sanjoseca.gov>; RC4
Some people who received this message don't often is important	get email from	Learn why this
[External Email]		

Hi,

I entered a map into the Public Gallery. It's titled "Starting Point". My goal was to keep the districts fairly compact and have a starting point to work with that does not keep dismantling all of the downtown neighborhoods and chipping away at pocket areas.

#### https://districtr.org/edit/63803?event=san\_jose

Redistricting affects everyone in the city. Yet downtown has been getting the most drastic changes on all of the maps that the commission has proposed. It's disturbing that D3 does not have representation and it wasn't a priority to fill the vacancy during this time that maps are being reviewed and the meetings have moved from monthly to weekly.

Please take this map under consideration.

Thank you, Cheryl

#### San Jose Downtown Redistricting Draft Map Review – D3

Mark Schroeder < Thu 10/14/2021 6:23 AM To: Taber, Toni <toni.taber@sanjoseca.gov>; redistricting <redistricting@sanjoseca.gov>; City Clerk <city.clerk@sanjoseca.gov> Some people who received this message don't often get email from Learn why this is important

[External Email]

Hi City of San Jose Redistricting group,

I live in D3 Downtown San Jose.

None of the 3 proposed maps (A, B, C) are acceptable because each of these maps tears up our downtown neighborhood of interest.

Why has D3 district not been included in the redistricting process (ie we have no representative on the committee)?

It appears the redistricting committee hasn't spelled out the goals of each proposal to explain their thinking. Ready, Fire, Aim isn't the best process.

Thank you,

Mark Schroeder San Jose, CA

#### Redistricting 2021, District 3

Judith Lessow-Hurley <			
Wed 10/13/2021 5:54 PM			
To: Peralez, Raul <raul.peralez@s. Cc: Vendome Neighborhood Asso</raul.peralez@s. 	•	ina <redistrictina@< th=""><th>sanjoseca.gov&gt;</th></redistrictina@<>	sanjoseca.gov>
You don't often get email from	<u> </u>	Learn why this is im	<u>ıportant</u>
[External Email]			

To Council member Peralez and the Redistricting Committee.

While the maps of the proposed redistricting are difficult to decipher, a careful look suggests that the Vendome, a historic neighborhood like the Hensley Historic neighborhood and Japantown, on the north end of downtown San Jose, will be separated from downtown and added to a new district that reaches north to Alviso. Indeed, it looks like care was taken to excise the Vendome neighborhood from its immediate neighbors in the new plan.

Your quidelines state: "In any redistricting, the Council shall make the Districts as nearly equal in population as may be practicable, and may, in establishing the boundaries of the Districts, give consideration to (a) natural boundaries, street lines and/or City boundaries; (b) geography; (c) cohesiveness, contiguity, integrity and compactness of territory; and (d) community of interests within each District."

In view of those guidelines, it's hard to imagine a cogent rationale for separating our small neighborhood from downtown and from the surrounding areas like the Hensley and Japantown. We are boundaried on the west by Highway 87 and on the north by Taylor Street.

Indeed, our light rail station, Ayer/Japantown is the first one past St. James Park. It is, in fact, several blocks closer to the Vendome than it is to J-town. Many of us moved here to be part of downtown and we enjoy its benefits (the MLK library, Xmas in the park, the Opera). We also deal with the challenges of proximity to the downtown area including homeless encampments, vagrants and addicts, noise issues, and a shortage of parking. So separating the Vendome from its downtown neighbors makes no sense.

Perhaps this decision was impacted by the fact that District 3 has not had full representation on the committee. I hope the committee will reconsider its decision in that regard, listen to the community and give us our rightful place as a downtown neighborhood.

**Judith Hurley** Vendome Resident

#### Re: Redistricting 2021, District 3

Ann McInnis <			
Thu 10/14/2021 7:42 AM	-		
<b>To:</b> Judith Lessow-Hurley < <b>Cc:</b> Peralez, Raul <raul.peralez@sanioseca.gov>; redi Association &lt;</raul.peralez@sanioseca.gov>	istricting <redistrict< td=""><td>iing@sanjoseca.gov&gt;; Ver</td><td>ndome Neighborhood</td></redistrict<>	iing@sanjoseca.gov>; Ver	ndome Neighborhood
Some people who received this message don't oft this is important	ten get email from		<u>Learn why</u>
[External Email]			

To Council member Peralez and the Redistricting Committee,

I would concur with the previous statements from Judith Hurley and Tod Williams that dividing the Vendome neighborhood from our neighbors in the Hensley and Japan Town neighborhoods is not consistent with the redistricting guidelines. I would also request more transparency in this process of redistricting as we are only now being informed of this proposal. Long time residents and property owners question the logic and justification for this proposal to separate the Vendome neighborhood from its downtown neighbors.

I hope that this proposal will be reconsidered and that the Vendome Neighborhood, which has historically and logically been a vital part of the downtown, remain part of District 3. Sincerely.

Ann McInnis

Vendome Resident

On Wed, Oct 13, 2021 at 5:54 PM Judith Lessow-Hurley < wrote: To Council member Peralez and the Redistricting Committee.

While the maps of the proposed redistricting are difficult to decipher, a careful look suggests that the Vendome, a historic neighborhood like the Hensley Historic neighborhood and Japantown, on the north end of downtown San Jose, will be separated from downtown and added to a new district that reaches north to Alviso. Indeed, it looks like care was taken to excise the Vendome neighborhood from its immediate neighbors in the new plan.

Your guidelines state: "In any redistricting, the Council shall make the Districts as nearly equal in population as may be practicable, and may, in establishing the boundaries of the Districts, give consideration to (a) natural boundaries, street lines and/or City boundaries; (b) geography; (c) cohesiveness, contiguity, integrity and compactness of territory; and (d) community of interests within each District.'

In view of those guidelines, it's hard to imagine a cogent rationale for separating our small neighborhood from downtown and from the surrounding areas like the Hensley and Japantown. We are boundaried on the west by Highway 87 and on the north by Taylor Street.

Indeed, our light rail station, Ayer/Japantown is the first one past St. James Park. It is, in fact, several blocks closer to the Vendome than it is to J-town. Many of us moved here to be part of downtown and we enjoy its benefits (the MLK library, Xmas in the park, the Opera). We also deal with the challenges of proximity to the downtown area including homeless encampments, vagrants and addicts,

noise issues, and a shortage of parking. So separating the Vendome from its downtown neighbors makes no sense.

Perhaps this decision was impacted by the fact that District 3 has not had full representation on the committee. I hope the committee will reconsider its decision in that regard, listen to the community and give us our rightful place as a downtown neighborhood.

Judith Hurley Vendome Resident

You received this message because you are subscribed to the Google Groups "Vendome Neighborhood Association" group.

To unsubscribe from this group and stop receiving emails from it, send an email to

To view this discussion on the web visit

https://groups.google.com/d/msgid/vendomesj/1760388311.1386697.1634172880201%40mail.yaho o.com.

### Redistricting - Draft Map Review - D3 input

Christine Hanchett < Thu 10/14/2021 8:46 AM

To: redistricting <redistricting@sanjoseca.gov>; City Clerk <city.clerk@sanjoseca.gov>

[You don't often get email from Learn why this is important at

http://aka.ms/LearnAboutSenderIdentification.]

[External Email]

Please do not remove Naglee Park from the Northside and University districts. What happens and affects these districts is much more impactful to what happens in Naglee Park than the Eastside neighborhoods.

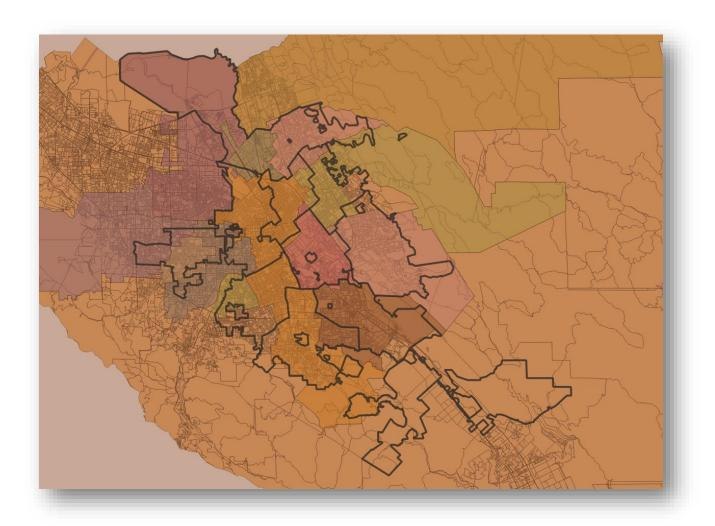


### **Alternative Redistricting Plan 1**

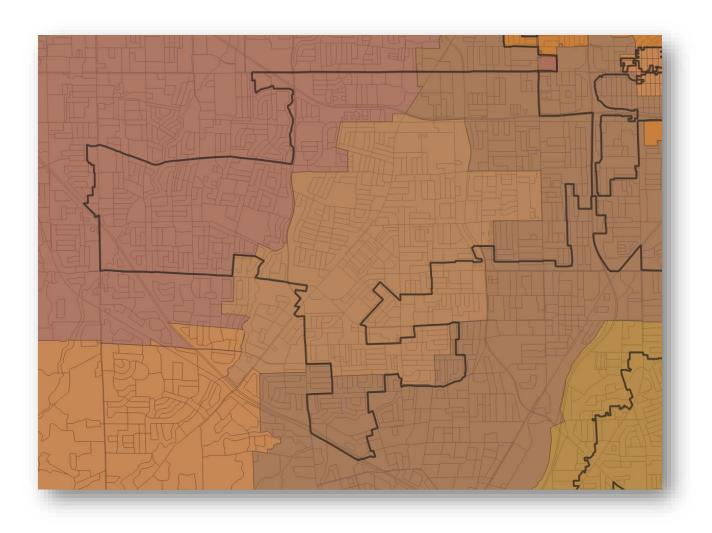
James Nakamura <	
Thu 10/14/2021 8:57 AM	
To: redistricting <redistricting@sanjoseca.gov> Cc: &lt;</redistricting@sanjoseca.gov>	
[You don't often get email from	Learn why this is important at
http://aka.ms/LearnAboutSenderIdentification.]	_

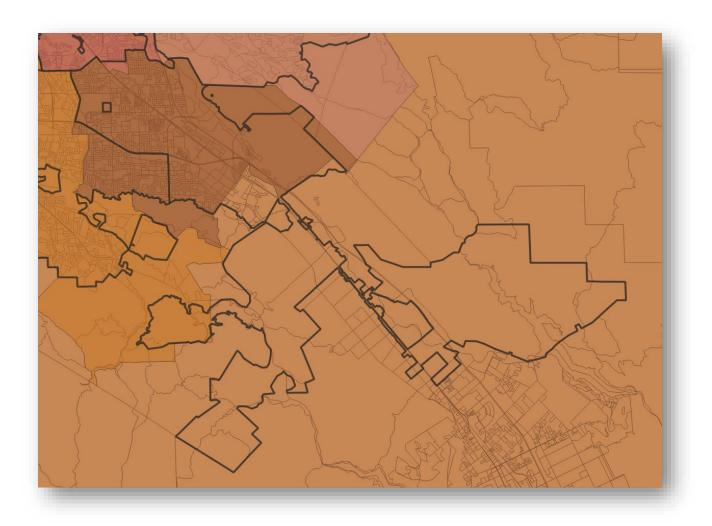
[External Email]

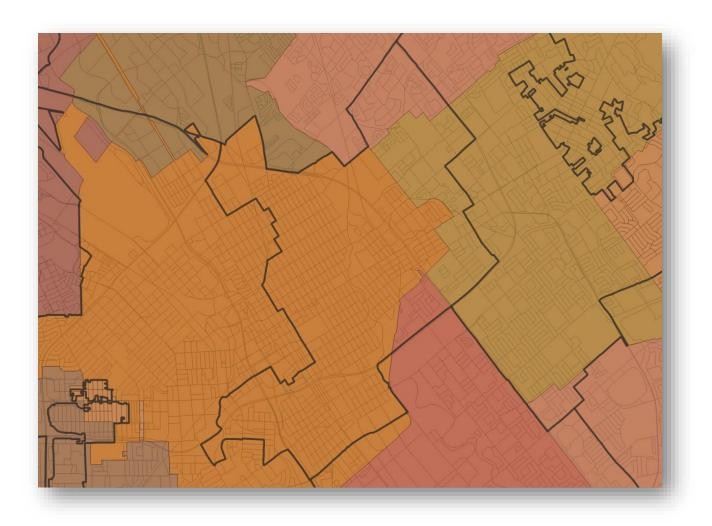
### Alternative Redistricting Plan #11

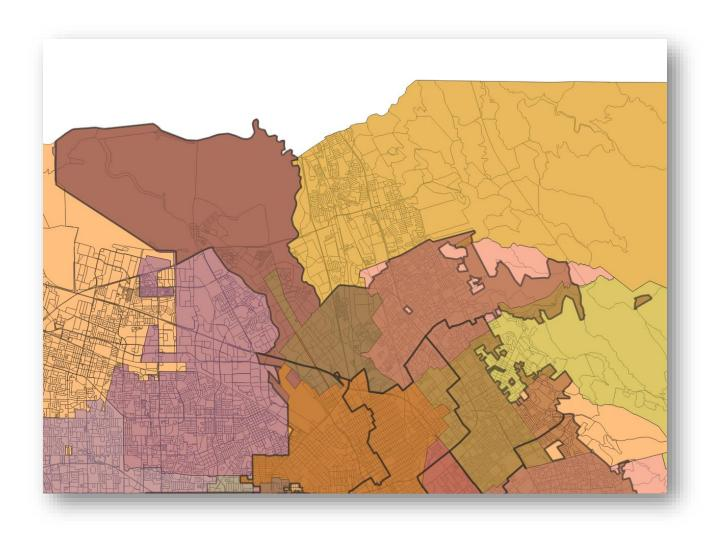


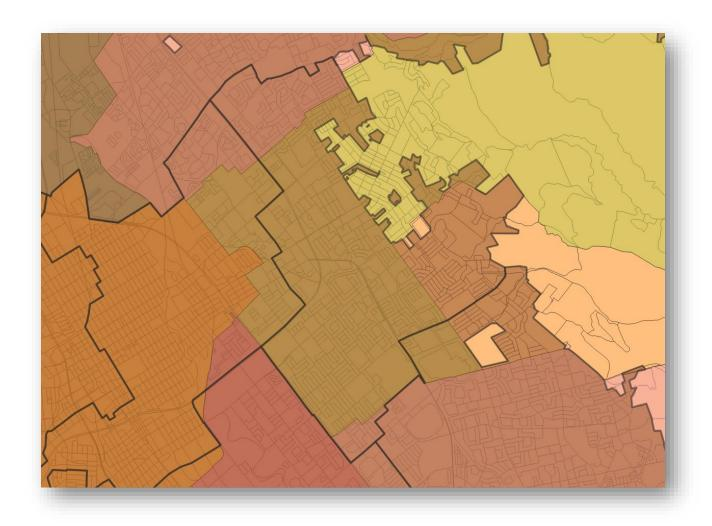
<sup>&</sup>lt;sup>1</sup> The constituent school districts of San José. School district boundaries according to the U.S. Census Bureau and the actual boundaries of school districts may vary. Perhaps the school district boundaries according to the U.S. Census Bureau could be considered as generalized school district boundaries. The school district boundaries of this presentation are school district boundaries according to the U.S. Census Bureau. The author of this presentation does not guarantee the accuracy of any of the information in this presentation.

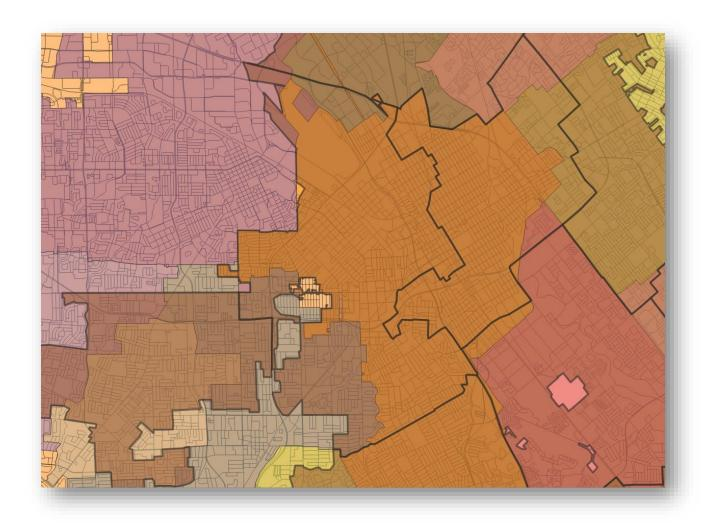


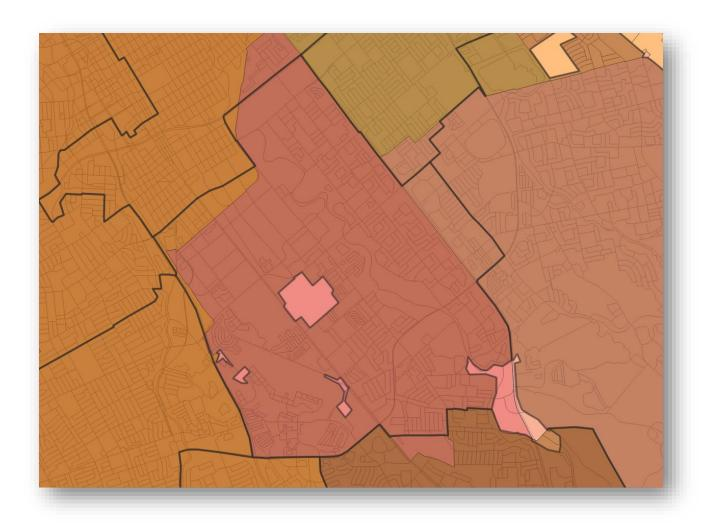


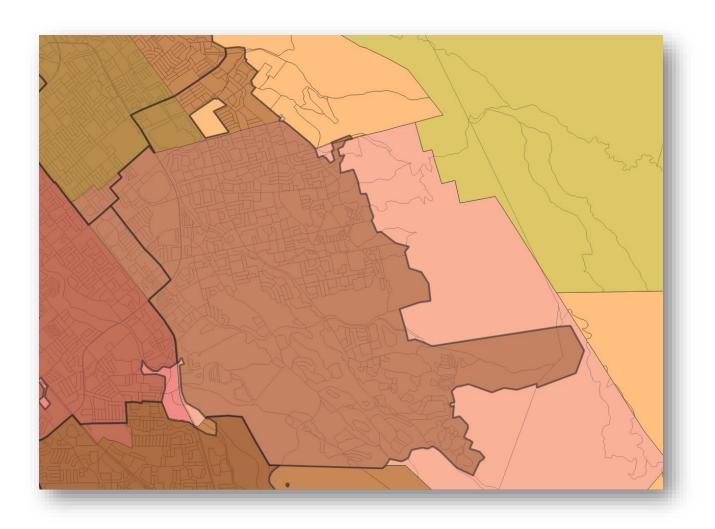


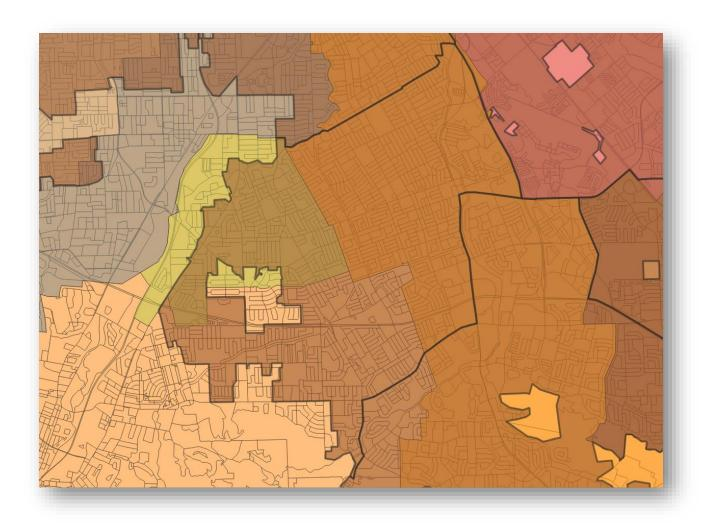


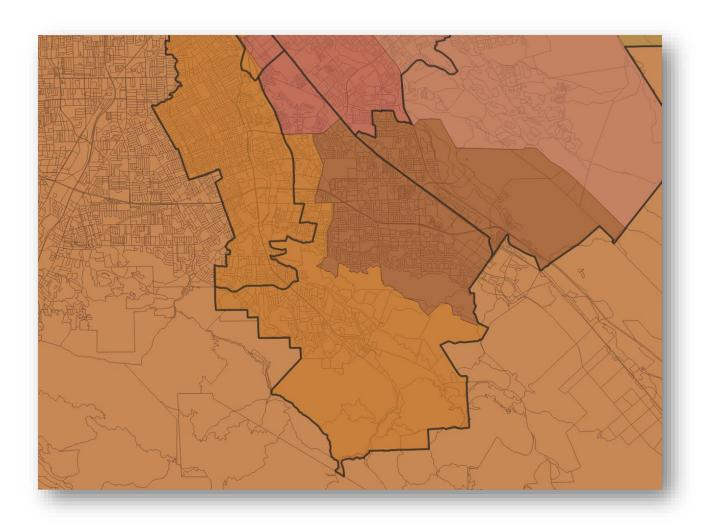













### **Alternative Redistricting Plan 1**

James Nakamura <	
Thu 10/14/2021 8:58 AM	_
To: redistricting <redistricting@sanjoseca.gov> Cc: &lt;</redistricting@sanjoseca.gov>	
[You don't often get email from <a href="http://aka.ms/LearnAboutSenderIdentification.">http://aka.ms/LearnAboutSenderIdentification.</a> ]	Learn why this is important at


[External Email]


This message is from outside the City email system. Do not open links or attachments from untrusted sources.


### Alternative Redistricting Plan #11





<sup>&</sup>lt;sup>1</sup> The constituent school districts of San José. School district boundaries according to the U.S. Census Bureau and the actual boundaries of school districts may vary. Perhaps the school district boundaries according to the U.S. Census Bureau could be considered as generalized school district boundaries. The school district boundaries of this presentation are school district boundaries according to the U.S. Census Bureau. The author of this presentation does not guarantee the accuracy of any of the information in this presentation.


























### **Alternative Redistricting Plan 1 Files**

James Nakamura <	
Thu 10/14/2021 9:00 AM	•
To: redistricting <redistricting@sanjoseca.gov> Cc: &lt;</redistricting@sanjoseca.gov>	<u></u>
[You don't often get email from	Learn why this is important at
http://aka.ms/LearnAboutSenderIdentification.]	

[External Email]

This message is from outside the City email system. Do not open links or attachments from untrusted sources.

#### Alternative Redistricting Plan 1, Updated Version

James Nakamura <	
Thu 10/14/2021 9:23 AM	
To: redistricting <redistricting@sanjoseca.gov> Cc: &lt;</redistricting@sanjoseca.gov>	
[You don't often get email from <a href="http://aka.ms/LearnAboutSenderIdentification.">http://aka.ms/LearnAboutSenderIdentification.</a> ]	Learn why this is important at

[External Email]

Dear San Jose City Staff:

My "Alternative Redistricting Plan #1" presentation has an incorrect map for District 10.

Attached is the revised "Alternative Redistricting Plan #1" presentation with the correct map for District 10.


Thank you for your consideration.

Sincerely,


James Nakamura


This message is from outside the City email system. Do not open links or attachments from untrusted sources.


### Alternative Redistricting Plan #11





<sup>&</sup>lt;sup>1</sup> The constituent school districts of San José. School district boundaries according to the U.S. Census Bureau and the actual boundaries of school districts may vary. Perhaps the school district boundaries according to the U.S. Census Bureau could be considered as generalized school district boundaries. The school district boundaries of this presentation are school district boundaries according to the U.S. Census Bureau. The author of this presentation does not guarantee the accuracy of any of the information in this presentation.

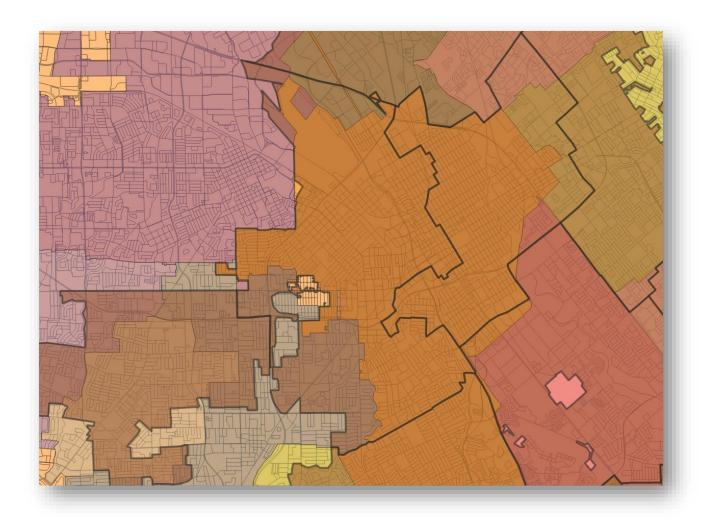











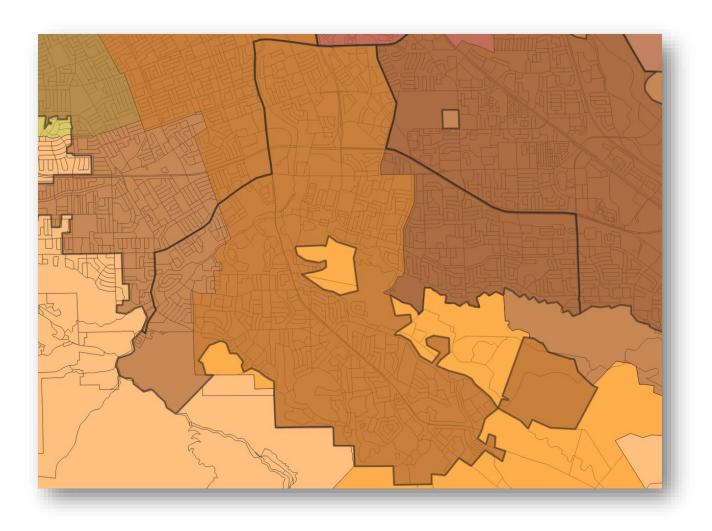




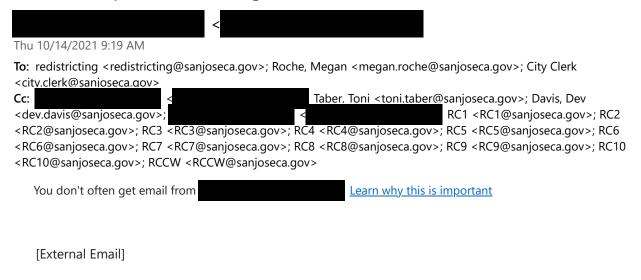








#### FW: 2021 Proposed Redistricting within San Jose



Please see below email and attachment. For some reason, we are having difficulty having our letter added to the public comments for redistricting. I am now sending from my personal email in case the city is for some reason blocking the @wgna.net emails. Could you please add our letter to the public records.

Regards,

De Anna Mirzadegan President Willow Glen Neighborhood Association www.wgna.net

From:

Sent: Tuesday, October 12, 2021 8:23 PM

To: RC1@sanjoseca.gov; RC2@sanjoseca.gov; RC3@sanjoseca.gov;

RC4@sanjoseca.gov; RC5@sanjoseca.gov; RC6@sanjoseca.gov; RC7@sanjoseca.gov;

RC8@sanjoseca.gov; RC9@sanjoseca.gov; RC10@sanjoseca.gov;

Toni.Taber@sanjoseca.gov; RCCW@sanjoseca.gov

Cc:

Subject: RE: 2021 Proposed Redistricting within San Jose

I was advised that you did not receive WGNA's email and attached letter. Please see below and attached. Please add to the public comments.

Thank you,

De Anna Mirzadegan President Willow Glen Neighborhood Association www.wgna.net

From:

Sent: Saturday, October 9, 2021 9:40 AM

To: RC1@sanjoseca.gov; RC2@sanjoseca.gov; RC3@sanjoseca.gov;

RC4@sanjoseca.gov; RC5@sanjoseca.gov; RC6@sanjoseca.gov; RC7@sanjoseca.gov;

RC8@sanjoseca.gov; RC9@sanjoseca.gov; RC10@sanjoseca.gov;

Toni.Taber@sanjoseca.gov; RCCW@sanjoseca.gov

Cc:

Subject: 2021 Proposed Redistricting within San Jose

2021 City of San Jose Redistricting Commission,

Please see attached letter from the Willow Glen Neighborhood Association

regarding the proposed redistricting.

Sincerely,

De Anna Mirzadegan President Willow Glen Neighborhood Association www.wgna.net [1]

Links: \_\_\_\_\_

[1] http://www.wgna.net

<2021 Proposed Redistricting.pdf>

This message is from outside the City email system. Do not open links or attachments from untrusted sources.



To the 2021 City of San Jose Redistricting Commission:

On behalf of the Willow Glen Neighborhood Association (WGNA), we submit this letter regarding potential changes to the District 6 (D6) boundaries.

First, we would like to thank the commissioners for their candor at the October 7 meeting. WGNA agrees with the commissioner comments and believes Redistricting Partners draft maps were confusing, lacked compactness, and created unnecessary angst for every council district. Also concerning was the potential loss of Latino representation on the city council based on the draft maps

Willow Glen is one of San Jose's oldest neighborhoods which until 1936 was its own incorporated town. Willow Glen residents have a long history of civic and cultural engagement, always striving to create a community built on friendship and kindness with their neighbors. Willow Glen is a welcoming and diverse community representing an inspiring number of ethnic and religious groups with origins from across the globe. Willow Glen is also home to a substantial LGBT population choosing Willow Glen for its sense of community and proximity to the LGBT community center in District 6.

Willow Glen is centered around city-resource facilities including the Willow Glen Library and Willow Glen Community Center. Notably, Willow Glen has the oldest population – 70 plus – living alone in San Jose and prior to the pandemic, utilized city facilities extensively for lunches and social enrichment. Willow Glen parks provide opportunities to stroll, walk canine companions, and participate in activities such as lawn bowling. It is important these facilities remain within the domain of the District 6 Councilmember to keep these facilities available and well maintained.

Willow Glen is not only a geographic area but an established, genuine community of interest with shared values, and experiences including that of commerce, family, history, institutional, religious, schools (private and public), social, youth sports leagues, volunteerism, and civic pride. These are all attributes every District in San Jose would hope to develop within its neighborhood business districts and neighborhoods.

Ten years ago, the 2011 Redistricting Commission held meetings in every council district with nominal attendance, except for D6. The D6 meeting was held on May 9, 2011 at the Willow Glen Community Center to a standing room only crowd of over 300 attendees.

The immense turnout was created by the 2011 Redistricting Commission's proposed changes to the district boundary for Willow Glen, even though options existed to balance San Jose's population without dividing the neighborhood. Approximately 75% of the 300 attendees were D6 residents who passionately expressed they did not want to be moved into the adjacent council district with a redrawn boundary. A smaller group of attendees living just outside the southern boundary of D6 were asking to

rejoin D6 because their homes were removed from D6 when the boundary was changed in 1991 with little notice.

Former Willow Glen Councilmember Nancy Ianni spoke at this same meeting in 2011, explaining how the border used to go to Foxworthy Ave and that the commission should consider reuniting the neighborhood. Nancy Ianni said at minimum, the commission should do no further harm and not make more changes to the D6/D9 boundary as it would further disenfranchise Willow Glen residents.

The 2011 Redistricting Commission heard the overwhelming feedback and chose to implement boundary adjustments west of Highway 880 (Winchester-Hamilton-Moorpark-Hwy 880) and Capitol Expressway (Capitol-Pearl-Hillsdale-Hwy 87). Notably this included the entire Hamann Park neighborhood, home to former D6 Councilmember Frank Fiscalini, which was moved to D1. Areas west of Highway 880, and the Rubino Circle development should continue to be the primary areas for consideration as these are logical and practical census tract scenarios discussed in 2011 and would result in both compactness and contiguity.

As much as the WGNA would prefer the entire Willow Glen neighborhood be within one council district – as it was previously and as it exists today within other government districts – we also realize that this may be a challenge with the simultaneous goal of approximating population in each district. Therefore, perhaps reunification can be done incrementally such as reuniting the census tract between Booksin-Briarwood-Curtner-Husted with D6. Should there be further flexibility then simply extend the current boundary along Husted Dr west to Meridian. There is precedent for reunification as was done for the Berryessa neighborhood at the state level in 2011.

At a minimum, we recommend no changes to the present boundary in Willow Glen between D6 and D9. We recommend that planning staff present to the commission all the letters received from Willow Glen residents in 2011 regarding the proposed changes at that time. These letters will provide historical context and background that will enable commissioners to focus their efforts right up front to other prospective boundary changes.

We leave one final question. Are boundary changes needed at all based on the actual 2020 census data?

Sincerely,

De Anna Mirzadegan President Willow Glen Neighborhood Association

www.wgna.net