RULES COMMITTEE: 5/6/2020

Item: E

File ID: ROGC 20-174



Memorandum

TO: Honorable Mayor &

City Council

FROM: Toni J. Taber, CMC

City Clerk

SUBJECT: The Public Record

April 24, 2020 - April 30, 2020

DATE: May 6, 2020

ITEMS FILED FOR THE PUBLIC RECORD

Letters from Boards, Commissions, and Committees

Letters from the Public

- Letter from Verizon, dated April 27, 2020, regarding: Notification Letter for CA_SJ_SANJOSE_DTSOUTH_068 – B, CA_SJ_SANJOSE_EAST_029 – A, CA_SJ_SANJOSE_NORTH_097 - A, SAN JOSE, CA/GTE Mobilnet California LP.
- Letter from Verizon, dated April 27, 2020, regarding: Notification Letter for CA_SJ_SANJOSE_NORTH_260 – A, CA_SJ_SANJOSE_NORTH_278 – A, CA_SJ_SANJOSE_NORTH_287 – A, CA_SJ_SANJOSE_SOUTH_160 – A, CA_SJ_SANJOSE_SOUTH_255 – A, CA_SJ_SANJOSE_NORTH_024 - C, San José, CA/GTE Mobilnet California LP.
- 3. Letter from Verizon, dated April 27, 2020, regarding: Notification Letter for CA_SJ_SANJOSE_DTSOUTH_010 A, CA_SJ_SANJOSE_EAST_024 A, CA_SJ_SANJOSE_NORTH_256 A, CA_SJ_SANJOSE_NORTH_263 A, CA_SJ_SANJOSE_SOUTH_103 A, San José, CA/GTE Mobilnet California LP.
- 4. Letter from Verizon, dated April 28, 2020, regarding: Notification Letter for CA_SJ_SANJOSE_DTSOUTH_121 A, CA_SJ_SANJOSE_EAST_042 A, CA_SJ_SANJOSE_EAST_054 A, CA_SJ_SANJOSE_EAST_142 A, CA_SJ_SANJOSE_NORTH_247 A, CA_SJ_SANJOSE_North_250, CA_SJ_SANJOSE_NORTH_267 A, San José, CA/GTE Mobilnet California LP.
- Letter from Verizon, dated April 29, 2020, regarding: Notification Letter for CA_SJ_SANJOSE_SOUTH_181 – A, CA_SJ_SANJOSE_SOUTH_197 – A, CA_SJ_SANJOSE_SOUTH_206 – A, CA_SJ_SANJOSE_SOUTH_213 – A, CA_SJ_SANJOSE_SOUTH_245 – A, CA_SJ_SANJOSE_WEST_161 – A, SF SC County Fairground 002 - C, CA/GTE Mobilnet California LP.

Rules and Open Government Committee

May 6, 2020

Subject: Public Record

Page 2

- 6. Letter from Blair Beekman, dated April 30, 2020, regarding: blair beekman. April 30, 2020. Item 8.1c.
- 7. Letter from Blair Beekman, dated April 30, 2020, regarding: blair beekman. sj. city council. April 28, 2020. Consent Calendar. Item 2.1.
- 8. Letter from Blair Beekman, dated April 30, 2020, regarding: blair beekman. sj city council. April 28, 2020. Item. 8.1b.
- 9. Letter from Blair Beekman, dated April 30, 2020, blair beekman. sj city council 4.28.20. Item.5.1.
- 10. Letter from Blair Beekman, dated April 30, 2020 blair beekman. sj city council. April 28, 2020. Item 8.1a.

Toni J. Taber, CMC

City Clerk

TJT/tt



Apr 27, 2020 Public Record: 1

Consumer Protection and Enforcement Division California Public Utilities Commission 505 Van Ness Avenue San Francisco, CA 94102 GO159Areports@cpuc.ca.gov

RE: Notification Letter for CA_SJ_SANJOSE_DTSOUTH_068 - B

CA_SJ_SANJOSE_EAST_029 - A
CA_SJ_SANJOSE_NORTH_097 - A

SAN JOSE, CA /GTE Mobilnet California LP

This is to provide the Commission with notice according to the provisions of General Order No. 159A of the Public Utilities Commission of the State of California ("CPUC") for the project described in Attachment A.

A copy of this notification letter is also being provided to the appropriate local government agency for its information. Should there be any questions regarding this project, or if you disagree with any of the information contained herein, please contact the representative below.

Verizon Wireless

Ann Goldstein Coordinator RE & Compliance - West Territory 1515 Woodfield Road, #1400 Schaumburg, IL 60173 WestAreaCPUC@VerizonWireless.com



JUR	ISDICTION	PLANNING MANAGER	CITY MANAGER	CITY CLERK	DIRECTOR OF SCHOOL BOARD	COUNTY
City	of San Jose	Elizabeth.Koki@sanjoseca.gov	webmaster.manager@sanjoseca.gov	cityclerk@sanjoseca.gov		Santa Clara

VZW Legal Entity GTE Mobilnet California LP			Site Name	Site A	ddress	Tower Design	Size of Building or NA
		CA_SJ_SAN	JOSE_DTSOUTH_068 - B	1449 Tully Road, San Jose , CA95122		Utility pole/tower	N/A
Site Latitude	Site Longitude	PS Location Code	Tower Appearance	Tower Height (in feet)	Type of Approval	Approval Issue Date	
37°19'1.571"N	121°50'2.051"WNAD(83)	517444	Antenna Rad 25.6	30	Permitting	04/23/2019	

Project Description: • Install (3) (N) Antenna/Radio on (E) Street Light Pole

• Install (N) FCC signage

• Install (N) Disconnect

• Install (N) Smart Meter

• Install (N) Fiber Junction Box

• Install (N) CSJ Pull Box

• Install (N) Conduit for Power

• Extend (4)(E) Foundation Anchor Bolts (Refer to EQ-4 Sheet)

VZW Legal Entity			Site Name	Site A	ddress	Tower Design	Size of Building or NA
GTE Mobilnet California LP		CA_SJ_S/	ANJOSE_EAST_029 - A	2192 NEWTON AVENUE, SAN JOSE , CA95122		Public Lighting Structure	N/A
Site Latitude	Site Longitude	PS Location Code	Tower Appearance	Tower Height (in feet)	Type of Approval	Approval Issue Date	
37°20'34.149"N	121°49'56.471"WNAD(83)	565251	Antenna Rad 25.6	30	Permitting	04/23/2019	

Project Description: • Install (3) (N) Antenna/Radio on (E) Street Light Pole

• Install (N) FCC signage

• Install (N) Disconnect

• Install (N) Smart Meter

• Install (N) CSJ Pull Box

• Install (N) Conduit for Power



VZW Legal Entity		Site Name		Site Address		Tower Design	Size of Building or NA
GTE Mobilnet California LP		CA_SJ_SA	NJOSE_NORTH_097 - A	735 EAST MISSION ST, SAN JOSE , CA95112		Public Lighting Structure	N/A
Site Latitude	Site Longitude	PS Location Code	Tower Appearance	Tower Height (in feet)	Type of Approval	Approval Issue Date	
37°21'30.32"N	121°53'12.48"WNAD(83)	541939	Antenna Rad 25.6	30	Permitting	04/23/2019	

Project Description: • Install (3) (N) Antenna/Radio on (E) Street Light Pole

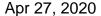
• Install (N) FCC signage

• Install (N) Disconnect
• Install (N) Smart Meter

• Install (N) Fiber Junction Box

• Install (N) CSJ Pull Box

• Install (N) Conduit for Power





Consumer Protection and Enforcement Division California Public Utilities Commission 505 Van Ness Avenue San Francisco, CA 94102 GO159Areports@cpuc.ca.gov

RE: Notification Letter for CA SJ SANJOSE NORTH 260 - A

CA_SJ_SANJOSE_NORTH_278 - A
CA_SJ_SANJOSE_NORTH_287 - A
CA_SJ_SANJOSE_SOUTH_160 - A
CA_SJ_SANJOSE_SOUTH_255 - A
CA_SJ_SANJOSE_NORTH_024 - C

San Jose, CA /GTE Mobilnet California LP

This is to provide the Commission with notice according to the provisions of General Order No. 159A of the Public Utilities Commission of the State of California ("CPUC") for the project described in Attachment A.

A copy of this notification letter is also being provided to the appropriate local government agency for its information. Should there be any questions regarding this project, or if you disagree with any of the information contained herein, please contact the representative below.

Verizon Wireless

Ann Goldstein Coordinator RE & Compliance - West Territory 1515 Woodfield Road, #1400 Schaumburg, IL 60173 WestAreaCPUC@VerizonWireless.com



JURISDICTION	PLANNING MANAGER	CITY MANAGER	CITY CLERK	DIRECTOR OF SCHOOL BOARD	COUNTY
City of San Jose	Elizabeth.Koki@sanjoseca.gov	webmaster.manager@sanjoseca.gov	cityclerk@sanjoseca.gov		Santa Clara

VZW Legal Entity			Site Name	Site Address		Tower Design	Size of Building or NA
GTE Mobilnet California LP		CA_SJ_SA	NJOSE_NORTH_260 - A	2810 MABURY ROAD, San Jose , CA95133		Public Lighting Structure	N/A
Site Latitude	Site Longitude	PS Location Code	Tower Appearance	Tower Height (in feet)	Type of Approval	Approval Issue Date	
37°22'48.782"N	121°50'51.13"WNAD(83)	566382	Antenna Rad 25.6	30.7	Permitting	04/15/2020	

• Install (3) (N) Antenna/Radio

• Install (N) FCC signage

• Install (N) Disconnect

• Install (N) Smart Meter

• Install (N) Fiber Junction Box

• Install (N) Pull Box Per CSJ Standards

• Install (N) CSJ Service Pull Box

• Extend (4)(E) Foundation Anchor Bolts (Refer to EQ-4 Sheet)

VZW Legal Entity		Site Name		Site Address		Tower Design	Size of Building or NA
GTE Mol	GTE Mobilnet California LP		NJOSE_NORTH_278 - A	1801 STOWE AVE, San Jose , CA95116		Public Lighting Structure	N/A
Site Latitude	Site Longitude	PS Location Code	Tower Appearance	Tower Height (in feet)	Type of Approval	Approval	Issue Date
37°21'07.71"N	121°51'08.59"WNAD(83)	573963	Antenna Rad 25.6	30	Permitting	04/15/2020	

Project Description: • Install (N) Type 10B Street Light Pole on (E) CIDH Pile Foundation

• Install (3) (N) Antenna/Radio

• Install (N) FCC signage

• Install (N) Disconnect

• Install (N) Smart Meter

• Install (N) Fiber Junction Box

• Install (N) Pull Box Per CSJ Standards

• Install (N) CSJ Service Pull Box



VZW Legal Entity		Site Name		Site Address		Tower Design	Size of Building or NA
GTE Mobilnet California LP		CA_SJ_SANJOSE_NORTH_287 - A		551 MCCREERY AVE, San Jose , CA95116		Public Lighting Structure	N/A
Site Latitude	Site Longitude	PS Location Code	Tower Appearance	Tower Height (in feet)	Type of Approval	Approval Issue Date	
37°20'47.36"N	121°50'41.88"WNAD(83)	566400	Antenna Rad 25.6	30	Permitting	04/15/2020	

• Install (3) (N) Antenna/Radio

• Install (N) FCC signage • Install (N) Disconnect • Install (N) Smart Meter

• Install (N) Fiber Junction Box

• Install (N) Pull Box Per CSJ Standards

• Install (N) CSJ Service Pull Box

• Extend (4)(E) Foundation Anchor Bolts (Refer to EQ-4 Sheet)

VZW Legal Entity			Site Name	Site Address		Tower Design	Size of Building or NA
GTE Mobilnet California LP		CA_SJ_SA	NJOSE_SOUTH_160 - A	2415 RONCONADA DRIVE, SAN JOSE , CA95125		Public Lighting Structure	N/A
Site Latitude	Site Longitude	PS Location Code	Tower Appearance	Tower Height (in feet)	Type of Approval	Approval	Issue Date
37°17'32.129"N	121°52'45.779"WNAD(83)	573631	Antenna Rad 25.6	30	Permitting	04/15	5/2020

Project Description: • Install (N) Type 10B Street Light Pole on (E) CIDH Pile Foundation

• Install (3) (N) Antenna/Radio

• Install (N) FCC signage

• Install (N) Disconnect

• Install (N) Smart Meter

• Install (N) Fiber Junction Box

• Install (N) Pull Box Per CSJ Standards

• Install (N) CSJ Service Pull Box



VZW Legal Entity		Site Name		Site Address		Tower Design	Size of Building or NA
GTE Mobilnet California LP		CA_SJ_SA	NJOSE_SOUTH_255 - A	592 NEW COMPTON DR, SAN JOSE , CA95136		Public Lighting Structure	N/A
Site Latitude	Site Longitude	PS Location Code	Tower Appearance	Tower Height (in feet)	Type of Approval	Approval Issue Date	
37°15'46.588"N	121°51'6.898"WNAD(83)	574737	Antenna Rad 25.6	30	Permitting	04/15/2020	

• Install (3) (N) Antenna/Radio

• Install (N) FCC signage • Install (N) Disconnect • Install (N) Smart Meter

• Install (N) Fiber Junction Box

• Install (N) Pull Box Per CSJ Standards

• Install (N) CSJ Service Pull Box

• Extend (4)(E) Foundation Anchor Bolts (Refer to EQ-4 Sheet)

VZW Legal Entity		Site Name		Site Address		Tower Design	Size of Building or NA
GTE Mobilnet California LP		CA_SJ_SAI	NJOSE_NORTH_024 - C	3529 Zanker Rd, San Jose , CA95134		Public Lighting Structure	N/A
Site Latitude	Site Longitude	PS Location Code	Tower Appearance	Tower Height (in feet)	Type of Approval	Approval	Issue Date
37°24'21.96"N	121°56'5.82"WNAD(83)	517721	Antenna Rad 25.6	30	Permitting	04/15	5/2020

Project Description: • Install (N) Type 10B Street Light Pole on (E) CIDH Pile Foundation

• Install (3) (N) Antenna/Radio

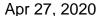
• Install (N) FCC signage

• Install (N) Disconnect • Install (N) Smart Meter

• Install (N) Fiber Junction Box

• Install (N) Pull Box Per CSJ Standards

• Install (N) CSJ Service Pull Box





Consumer Protection and Enforcement Division California Public Utilities Commission 505 Van Ness Avenue San Francisco, CA 94102 GO159Areports@cpuc.ca.gov

RE: Notification Letter for CA_SJ_SANJOSE_DTSOUTH_010 - A

CA_SJ_SANJOSE_EAST_024 - A
CA_SJ_SANJOSE_NORTH_256 - A
CA_SJ_SANJOSE_NORTH_263 - A
CA_SJ_SANJOSE_SOUTH_103 - A

SAN JOSE, CA /GTE Mobilnet California LP

This is to provide the Commission with notice according to the provisions of General Order No. 159A of the Public Utilities Commission of the State of California ("CPUC") for the project described in Attachment A.

A copy of this notification letter is also being provided to the appropriate local government agency for its information. Should there be any questions regarding this project, or if you disagree with any of the information contained herein, please contact the representative below.

Verizon Wireless

Ann Goldstein Coordinator RE & Compliance - West Territory 1515 Woodfield Road, #1400 Schaumburg, IL 60173 WestAreaCPUC@VerizonWireless.com



JURISDICTION	PLANNING MANAGER	CITY MANAGER	CITY CLERK	DIRECTOR OF SCHOOL BOARD	COUNTY
City of San Jose	Elizabeth.Koki@sanjoseca.gov	webmaster.manager@sanjoseca.gov	cityclerk@sanjoseca.gov		Santa Clara

VZW Legal Entity		Site Name		Site Address		Tower Design	Size of Building or NA
GTE Mol	GTE Mobilnet California LP CA_SJ_SANJOSE_DTSOUTH_010 - A 500 Orvis Ave, San Jose , CA95112		ın Jose , CA95112	Utility pole/tower	N/A		
Site Latitude	Site Longitude	PS Location Code	Tower Appearance	Tower Height (in feet)	Type of Approval	Approval	Issue Date
37°19'49.52"N	121°52'13.592"WNAD(83)	517353	Antenna Rad 25.6	30	Permitting	04/22	2/2020

• Install (3) (N) Antenna/Radio

• Install (N) FCC signage

• Install (N) Disconnect

• Install (N) Smart Meter

• Install (N) Fiber Junction Box

VZW Legal Entity		Site Name		Site Address		Tower Design	Size of Building or NA
GTE Mot	oilnet California LP	California LP CA_SJ_SANJOSE_EAST_024 - A 1650 CUNNINGHAM AVE, SAN JOSE , CA95122		Public Lighting Structure	N/A		
Site Latitude	Site Longitude	PS Location Code	Tower Appearance	Tower Height (in feet)	Type of Approval	Approval	Issue Date
37°19'38.288"N	121°49'59.211"WNAD(83)	570529	Antenna Rad 25.6	30	Permitting	04/22	2/2020

Project Description: • Install (N) Street Light Pole on (E) CIDH Pile Foundation

• Install (3) (N) Antenna/Radio

• Install (N) FCC signage

• Install (N) Disconnect

• Install (N) Smart Meter



VZW Legal Entity			Site Name	Site A	Site Address		Size of Building or NA
GTE Mol	bilnet California LP	CA_SJ_SANJOSE_NORTH_256 - A 3012 PENITENCIA CREEK ROAD, San Jose , CA95132		Public Lighting Structure	N/A		
Site Latitude	Site Longitude	PS Location Code	Tower Appearance	Tower Height (in feet)	Type of Approval	Approval	Issue Date
37°23'18.881"N	121°50'55.382"WNAD(83)	566378	Antenna Rad 25.6	30.8	Permitting	04/22	2/2020

• Install (3) (N) Antenna/Radio

• Install (N) FCC signage
• Install (N) Disconnect
• Install (N) Smart Meter
• Install (N) Fiber Junction Box

VZW Legal Entity		Site Name		Site Address		Tower Design	Size of Building or NA
GTE Mol	GTE Mobilnet California LP CA_SJ_SANJOSE_NORTH_263 - A		698 HIGH GLEN DRIVE, San Jose , CA95133		Public Lighting Structure	N/A	
Site Latitude	Site Longitude	PS Location Code	Tower Appearance	Tower Height (in feet)	Type of Approval	Approval	Issue Date
37°22'56.54"N	121°50'39.272"WNAD(83)	566385	Antenna Rad 25.6	30.8	Permitting	04/22	2/2020

Project Description: • Install (N) Street Light Pole on (E) CIDH Pile Foundation

• Install (3) (N) Antenna/Radio • Install (N) FCC signage

• Install (N) Disconnect • Install (N) Smart Meter



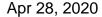
VZW Legal Entity			Site Name Site Address		ddress	Tower Design	Size of Building or NA
GTE Mol	Mobilnet California LP CA_SJ_SANJOSE_SOUTH_103 - A 410 MADISON CT, SAN JOSE , CA95123		Utility pole/tower	N/A			
Site Latitude	Site Longitude	PS Location Code	Tower Appearance	Tower Height (in feet)	Type of Approval	Approval	Issue Date
37°14'15.9"N	121°49'16.921"WNAD(83)	518006	Antenna Rad 25.6	30	Permitting	04/22	/2020

• Install (3) (N) Antenna/Radio

• Install (N) FCC signage

• Install (N) Disconnect

• Install (N) Smart Meter





Consumer Protection and Enforcement Division California Public Utilities Commission 505 Van Ness Avenue San Francisco, CA 94102 GO159Areports@cpuc.ca.gov

RE: Notification Letter for CA_SJ_SANJOSE_DTSOUTH_121 - A

CA_SJ_SANJOSE_EAST_042 - A
CA_SJ_SANJOSE_EAST_054 - A
CA_SJ_SANJOSE_EAST_142 - A
CA_SJ_SANJOSE_NORTH_247 - A
CA_SJ_SANJOSE_North_250
CA_SJ_SANJOSE_NORTH_267 - A

San Jose, CA /GTE Mobilnet California LP

This is to provide the Commission with notice according to the provisions of General Order No. 159A of the Public Utilities Commission of the State of California ("CPUC") for the project described in Attachment A.

A copy of this notification letter is also being provided to the appropriate local government agency for its information. Should there be any questions regarding this project, or if you disagree with any of the information contained herein, please contact the representative below.

Verizon Wireless

Ann Goldstein Coordinator RE & Compliance - West Territory 1515 Woodfield Road, #1400 Schaumburg, IL 60173 WestAreaCPUC@VerizonWireless.com



JURISDICTION	PLANNING MANAGER	CITY MANAGER	CITY CLERK	DIRECTOR OF SCHOOL BOARD	COUNTY
City of San Jose	Elizabeth.Koki@sanjoseca.gov	webmaster.manager@sanjoseca.gov	cityclerk@sanjoseca.gov		Santa Clara

VZW Legal Entity			Site Name	Site Address		Tower Design	Size of Building or NA
GTE Mobilnet California LP		CA_SJ_SANJOSE_DTSOUTH_121 - A		2267 S 10th Street, San Jose , CA95112		Utility pole/tower	N/A
Site Latitude	Site Longitude	PS Location Code	Tower Appearance	Tower Height (in feet)	Type of Approval	Approval	Issue Date
37°18'24.6"N	121°51'11.251"WNAD(83)	517537	Antenna Rad 25.6	30	Permitting	04/27	7/2020

• Install (3) (N) Antenna/Radio

• Install (N) FCC signage

• Install (N) Disconnect

• Install (N) Smart Meter

• Install (N) Fiber Junction Box

• Install (2) (N) Pull Box Per CSJ Box

• Extend (4)(E) Foundation Anchor Bolts (Refer to EQ-4 Sheet)

• Install (N) Conduit Between (N) Pull box and (E) Foundation

VZW Legal Entity		Site Name		Site Address		Tower Design	Size of Building or NA
GTE Mobilnet California LP		CA_SJ_SANJOSE_EAST_042 - A		2723 STORY ROAD, SAN JOSE , CA95122		Public Lighting Structure	N/A
Site Latitude	Site Longitude	PS Location Code	Tower Appearance	Tower Height (in feet)	Type of Approval	Approval	Issue Date
37°21'4.882"N	121°49'35.411"WNAD(83)	565363	Antenna Rad 25.6	30	Permitting	04/27	7/2020

Project Description: • Install (N) Street Light Pole on (E) CIDH Pile Foundation

• Install (3) (N) Antenna/Radio

• Install (N) FCC signage

• Install (N) Disconnect

• Install (N) Smart Meter

• Install (N) Fiber Junction Box

• Install (2) (N) Pull Box Per CSJ Box

• Extend (4)(E) Foundation Anchor Bolts (Refer to EQ-4 Sheet)

• Install (N) Conduit Between (N) Pull box and (E) Foundation



VZW Legal Entity		Site Name		Site Address		Tower Design	Size of Building or NA
GTE Mol	GTE Mobilnet California LP CA_SJ_SANJOSE_EAST_054 - A 2532 Brenford Dr, SAN JOSE , CA95122		Utility pole/tower	N/A			
Site Latitude	Site Longitude	PS Location Code	Tower Appearance	Tower Height (in feet)	Type of Approval	Approval	Issue Date
37°20'51.304"N	121°49'32.307"WNAD(83)	565258	Antenna Rad 25.6	30	Permitting	04/27	7/2020

• Install (3) (N) Antenna/Radio

• Install (N) FCC signage • Install (N) Disconnect • Install (N) Smart Meter

• Install (N) Fiber Junction Box

• Install (2) (N) Pull Box Per CSJ Box

• Extend (4)(E) Foundation Anchor Bolts (Refer to EQ-4 Sheet)
• Install (N) Conduit Between (N) Pull box and (E) Foundation

VZW Legal Entity			Site Name	Site Address		Tower Design	Size of Building or NA
GTE Mobilnet California LP		CA_SJ_SANJOSE_EAST_142 - A		3225 BRACKETT AVE, San Jose , CA95148		Public Lighting Structure	N/A
Site Latitude	Site Longitude	PS Location Code	Tower Appearance	Tower Height (in feet)	Type of Approval	Approval	Issue Date
37°19'51.359"N	121°47'15.091"WNAD(83)	565348	Antenna Rad 25.6	30	Permitting	04/27	7/2020

Project Description: • Install (N) Street Light Pole on (E) CIDH Pile Foundation

• Install (3) (N) Antenna/Radio

• Install (N) FCC signage

• Install (N) Disconnect

• Install (N) Smart Meter

• Install (N) Fiber Junction Box

• Install (2) (N) Pull Box Per CSJ Box

• Extend (4)(E) Foundation Anchor Bolts (Refer to EQ-4 Sheet)

• Install (N) Conduit Between (N) Pull box and (E) Foundation



VZW Legal Entity			Site Name	Site A	Site Address		Size of Building or NA		
GTE Mol	bilnet California LP	CA_SJ_SANJOSE_NORTH_247 - A 2990 BERRYESSA ROAD, San Jose , CA95132		CA_SJ_SANJOSE_NORTH_247 - A		2990 BERRYESSA ROAD, San Jose , CA95132		Public Lighting Structure	N/A
Site Latitude	Site Longitude	PS Location Code	Tower Appearance	Tower Height (in feet)	Type of Approval	Approval	Issue Date		
37°23'29.732"N	121°51'6.239"WNAD(83)	566369	Antenna Rad 25.6	30.7	Permitting	04/27	7/2020		

• Install (3) (N) Antenna/Radio

• Install (N) FCC signage • Install (N) Disconnect • Install (N) Smart Meter

• Install (N) Fiber Junction Box

• Install (2) (N) Pull Box Per CSJ Box

• Extend (4)(E) Foundation Anchor Bolts (Refer to EQ-4 Sheet)
• Install (N) Conduit Between (N) Pull box and (E) Foundation

VZW Legal Entity		Site Name		Site Address		Tower Design	Size of Building or NA
GTE Mobilnet California LP		CA_SJ_SANJOSE_North_250		1416 Piedmont Rd, San Jose , CA95132		Public Light Structure	N/A
Site Latitude	Site Longitude	PS Location Code	Tower Appearance	Tower Height (in feet)	Type of Approval	Approval	Issue Date
37°24'21.58"N	121°50'58.77"WNAD(83)	366372	Antenna Rad 25.6	30	Permitting	04/27	7/2020

Project Description: • Install (N) Street Light Pole on (E) CIDH Pile Foundation

• Install (3) (N) Antenna/Radio

• Install (N) FCC signage

• Install (N) Disconnect

• Install (N) Smart Meter

• Install (N) Fiber Junction Box

• Install (2) (N) Pull Box Per CSJ Box

• Extend (4)(E) Foundation Anchor Bolts (Refer to EQ-4 Sheet)

• Install (N) Conduit Between (N) Pull box and (E) Foundation



VZW Legal Entity			Site Name	Site Address		Tower Design	Size of Building or NA
GTE Mobilnet California LP		CA_SJ_SA	ANJOSE_NORTH_267 - A 2968 LITTLE ROCK DR, San Jose , 0		R, San Jose , CA95133	Public Lighting Structure	N/A
Site Latitude	Site Longitude	PS Location Code	Tower Appearance	Tower Height (in feet)	Type of Approval	Approval Issue Date	
37°22'44.98"N	121°50'32.80"WNAD(83)	566389	Antenna Rad 25.6	30	Permitting	04/27/2020	

• Install (3) (N) Antenna/Radio

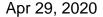
• Install (N) FCC signage • Install (N) Disconnect

• Install (N) Smart Meter

• Install (N) Fiber Junction Box

• Install (2) (N) Pull Box Per CSJ Box

• Extend (4)(E) Foundation Anchor Bolts (Refer to EQ-4 Sheet)
• Install (N) Conduit Between (N) Pull box and (E) Foundation





Consumer Protection and Enforcement Division California Public Utilities Commission 505 Van Ness Avenue San Francisco, CA 94102 GO159Areports@cpuc.ca.gov

RE: Notification Letter for CA SJ SANJOSE SOUTH 181 - A

CA_SJ_SANJOSE_SOUTH_197 - A
CA_SJ_SANJOSE_SOUTH_206 - A
CA_SJ_SANJOSE_SOUTH_213 - A
CA_SJ_SANJOSE_SOUTH_245 - A
CA_SJ_SANJOSE_WEST_161 - A
SF SC County Fairground 002 - C

San Jose, CA /GTE Mobilnet California LP

This is to provide the Commission with notice according to the provisions of General Order No. 159A of the Public Utilities Commission of the State of California ("CPUC") for the project described in Attachment A.

A copy of this notification letter is also being provided to the appropriate local government agency for its information. Should there be any questions regarding this project, or if you disagree with any of the information contained herein, please contact the representative below.

Verizon Wireless

Ann Goldstein Coordinator RE & Compliance - West Territory 1515 Woodfield Road, #1400 Schaumburg, IL 60173 WestAreaCPUC@VerizonWireless.com



JURISDICTION	PLANNING MANAGER	CITY MANAGER	CITY CLERK	DIRECTOR OF SCHOOL BOARD	COUNTY
City of San Jose	Elizabeth.Koki@sanjoseca.gov	webmaster.manager@sanjoseca.gov	cityclerk@sanjoseca.gov		Santa Clara

VZW Legal Entity			Site Name	Site Address		Tower Design	Size of Building or NA
GTE Mobilnet California LP		CA_SJ_SA	ANJOSE_SOUTH_181 - A 459 SEBASIAN WAY, S		SAN JOSE , CA95111	Public Lighting Structure	N/A
Site Latitude	Site Longitude	PS Location Code	Tower Appearance	Tower Height (in feet)	Type of Approval	Approval Issue Date	
37°16'59.812"N	121°49'37.51"WNAD(83)	573593	Antenna Rad 25.6	30	Permitting	04/26/2020	

• Install (3) (N) Antenna/Radio

• Install (N) FCC signage

• Install (N) Disconnect

• Install (N) Smart Meter

• Install (N) Fiber Junction Box

• Install (N) CSJ Pull Box

• Install (N) Conduit between (N) Pull Box and (E) CIDH Pile Foundation

• Install (N) Concrete Slab Per CSJ Standard

• Extend (4)(E) Foundation Anchor Bolts (Refer to EQ-4 Sheet)

VZW Legal Entity			Site Name	Site Address		Tower Design	Size of Building or NA
GTE Mobilnet California LP		CA_SJ_SA	SANJOSE_SOUTH_197 - A 4567 PALISADE		SAN JOSE , CA95111	Utility pole/tower	N/A
Site Latitude	Site Longitude	PS Location Code	Tower Appearance	Tower Height (in feet)	Type of Approval	Approval Issue Date	
37°16'46.1"N	121°48'51.441"WNAD(83)	573585	Antenna Rad 25.6	30	Permitting	04/26/2020	

Project Description: • Install (N) Type 10B Street Light Pole on (E) CIDH Pile Foundation

• Install (3) (N) Antenna/Radio

• Install (N) FCC signage

• Install (N) Disconnect

• Install (N) Smart Meter

• Install (N) Fiber Junction Box

• Install (N) CSJ Pull Box

• Install (N) Conduit between (N) Pull Box and (E) CIDH Pile Foundation

• Install (N) Concrete Slab Per CSJ Standard



VZW Legal Entity			Site Name	Site Address		Tower Design	Size of Building or NA
GTE Mobilnet California LP		CA_SJ_SA	SANJOSE_SOUTH_206 - A 650 GIR.		650 GIRAUDO DR, SAN JOSE , CA95111		N/A
Site Latitude	Site Longitude	PS Location Code	Tower Appearance	Tower Height (in feet)	Type of Approval	Approval Issue Date	
37°16'25.335"N	121°48'33.527"WNAD(83)	573590	Antenna Rad 25.6	30	Permitting	04/26/2020	

• Install (3) (N) Antenna/Radio

• Install (N) FCC signage • Install (N) Disconnect • Install (N) Smart Meter

• Install (N) CSJ Pull Box

• Install (N) Fiber Junction Box

• Install (N) Conduit between (N) Pull Box and (E) CIDH Pile Foundation

• Install (N) Concrete Slab Per CSJ Standard

• Extend (4)(E) Foundation Anchor Bolts (Refer to EQ-4 Sheet)

VZW Legal Entity			Site Name	Site Address		Tower Design	Size of Building or NA
GTE Mobilnet California LP		CA_SJ_SA	SANJOSE_SOUTH_213 - A 4000 Vistapark Dr, SAN J		AN JOSE , CA95136	Public Lighting Structure	N/A
Site Latitude	Site Longitude	PS Location Code	Tower Appearance	Tower Height (in feet)	Type of Approval	Approval Issue Date	
37°16'23.217"N	121°50'58.78"WNAD(83)	573636	Antenna Rad 25.6	30	Permitting	04/26/2020	

Project Description: • Install (N) Type 10B Street Light Pole on (E) CIDH Pile Foundation

• Install (3) (N) Antenna/Radio

• Install (N) FCC signage

• Install (N) Disconnect

• Install (N) Smart Meter

• Install (N) Fiber Junction Box

• Install (N) CSJ Pull Box

• Install (N) Conduit between (N) Pull Box and (E) CIDH Pile Foundation

• Install (N) Concrete Slab Per CSJ Standard



VZW Legal Entity			Site Name	Site Address		Tower Design	Size of Building or NA
GTE Mobilnet California LP		CA_SJ_SA	SANJOSE_SOUTH_245 - A 5051 EDENVIEW DR, SAN JC		SAN JOSE , CA95111	Public Lighting Structure	N/A
Site Latitude	Site Longitude	PS Location Code	Tower Appearance	Tower Height (in feet)	Type of Approval	Approval Issue Date	
37°15'58.02''N	121°48'43.89"WNAD(83)	574716	Antenna Rad 25.6	30	Permitting	04/26/2020	

• Install (3) (N) Antenna/Radio

• Install (N) FCC signage • Install (N) Disconnect • Install (N) Smart Meter

• Install (N) Fiber Junction Box

• Install (N) CSJ Pull Box

• Install (N) Conduit between (N) Pull Box and (E) CIDH Pile Foundation

• Install (N) Concrete Slab Per CSJ Standard

• Extend (4)(E) Foundation Anchor Bolts (Refer to EQ-4 Sheet)

VZW Legal Entity			Site Name	Site Address		Tower Design Size of Building o	
GTE Mobilnet California LP		CA_SJ_SA	SANJOSE_WEST_161 - A 990 Parkmoor Ave		San Jose , CA95128	Public Lighting Structure	N/A
Site Latitude	Site Longitude	PS Location Code	Tower Appearance	Tower Height (in feet)	Type of Approval	Approval Issue Date	
37°18'59.64"N	121°54'37.24"WNAD(83)	541864	Antenna Rad 25.6	30	Permitting	04/26/2020	

Project Description: • Install (N) Type 10B Street Light Pole on (E) CIDH Pile Foundation

• Install (3) (N) Antenna/Radio

• Install (N) FCC signage

• Install (N) Disconnect

• Install (N) Smart Meter

• Install (N) Fiber Junction Box

• Install (N) CSJ Pull Box

• Install (N) Conduit between (N) Pull Box and (E) CIDH Pile Foundation

• Install (N) Concrete Slab Per CSJ Standard



VZW Legal Entity			Site Name	Site Address		Tower Design	Size of Building or NA
GTE Mobilnet California LP		SF SC Co	County Fairground 002 - C 2341 S 7th, San		Jose , CA95112	Public Lighting Structure	N/A
Site Latitude	Site Longitude	PS Location Code	Tower Appearance	Tower Height (in feet)	Type of Approval	Approval Issue Date	
37°18'15.51"N	121°51'18.76"WNAD(83)	437400	Antenna Rad 25.6	30	Permitting	04/26/2020	

• Install (3) (N) Antenna/Radio

• Install (N) FCC signage • Install (N) Disconnect

• Install (N) Smart Meter

• Install (N) Fiber Junction Box

• Install (N) CSJ Pull Box

• Install (N) Conduit between (N) Pull Box and (E) CIDH Pile Foundation

• Install (N) Concrete Slab Per CSJ Standard

From: b. beekman

Sent: Thursday, April 30, 2020 10:30 AM

To: Agendadesk < Agendadesk @sanjoseca.gov >
Subject: blair beekman. April 30, 2020. Item 8.1c.

Dear community of San Jose, and city govt.,

With a few adjustments, it is hopeful and important, good community advocacy practices & human rights thinking, can mostly remain the same, pre & post, Covid-19.

I feel, from these good efforts, we can more easily prepare, and more honestly question, possible major changes, in the coming months.

And what may be, a short term, 2-4 year period, to respect & alleviate, an unprecedented level, of human suffering.

I hope, well established, human rights practices, can be considered, as a base, we can all rely on, in the coming months.

From: b. beekman

Sent: Thursday, April 30, 2020 10:42 AM **To:** Agendadesk < Agendadesk@sanjoseca.gov>

Subject: blair beekman. sj. city council. April 28, 2020. Consent Calendar. Item 2.1.

Dear community of San Jose, and city government,

Item 2.1 today, is about the approval, of many previous, committee & council agendas, from the past year,

And with what I think, are items, of city govt. tech., & its Complete Street Design studies, with the VTA.

I would like to relate this, to the S.J. Sunshine Ordinance, and its study sessions, of 2006-7.

A person can find, the S.J. Sunshine Ordinance of 2006-7, with all of its rough draft notes & study sessions, on the city govt. public website.

I feel, we are now better prepared, with more thought out guidelines, and legal precedents, about openness & accountability, with city govt./ community practices, since the time of 9.11.01.

With these good efforts, I am still hopeful, what can develop, if we work as, an entire community, towards more responsible, peaceful, transparent, minimal use practices, for the future of technology, data, & surveillance.

I feel, it is these ideas, that can also define the terms, proactive & sensitivity, in this time of emergency, and for our collective good future, as well.

Thank you, for community words, with items 2.8 and 2.9.

Good thoughts, for overall current issues of child care, and with, the possible growing issues, of coronavirus, & young people, as well.

From: b. beekman

Sent: Thursday, April 30, 2020 10:40 AM **To:** Agendadesk < Agendadesk@sanjoseca.gov>

Subject: blair beekman. sj city council. April 28, 2020. Item. 8.1b.

Dear community of San Jose, and city govt.,

My recent thoughts, on a staggered, tiered system, for economic & rental issues, in the following months, in San Jose, is based on the ideas -

To try stay together, as a whole community, at this time.

To keep specialized ideas & practices, to a minimum.

And for, the current national economy, to respect, an inflationary freeze period, at this time.

I feel, this can allow, local governments, to facilitate & accomplish more, for the people, of local communities.

And, in simpler, easier terms.

From: b. beekman

Sent: Thursday, April 30, 2020 10:30 AM **To:** Agendadesk < Agendadesk @sanjoseca.gov>

Subject: blair beekman. sj city council 4.28.20. Item.5.1.

Dear community of san jose and city govt.,

If applicable, I hope this item, will not be relying on, regional Measure B, transportation and environmental funding.

And there can be, other, positive funding options, with these current, airport planning issues.

I also hope, new federal guidelines, in how to isolate, airport pollution, will want to include, the City of Santa Clara, in more regular, transportation pollution metrics.

Can there also be, a few more, in-depth, public statements - with current city govt. thinking, of long-term, high-rise development ideas, around the airport.

And perhaps, how it can connect, to this current agenda item.

I hope, the simple, mild-mannered, practical thinking and planning, of the airport commission, is still doing well.

And they can still be considered, as a good resource, for all of the community, with this agenda item.

And in this worried time.

From: b. beekman

Sent: Thursday, April 30, 2020 10:30 AM **To:** Agendadesk < Agendadesk@sanjoseca.gov>

Subject: blair beekman. sj city council. April 28, 2020. Item 8.1a.

Dear community of San Jose, and city govt.,

I think, tenants, owners, and government, are all looking at the ideas, of what can be, full debt relief, for the duration, of the Covid-19 pandemic.

The question, is how to begin, to more openly talk about this. And that, all sides, can safely agree.