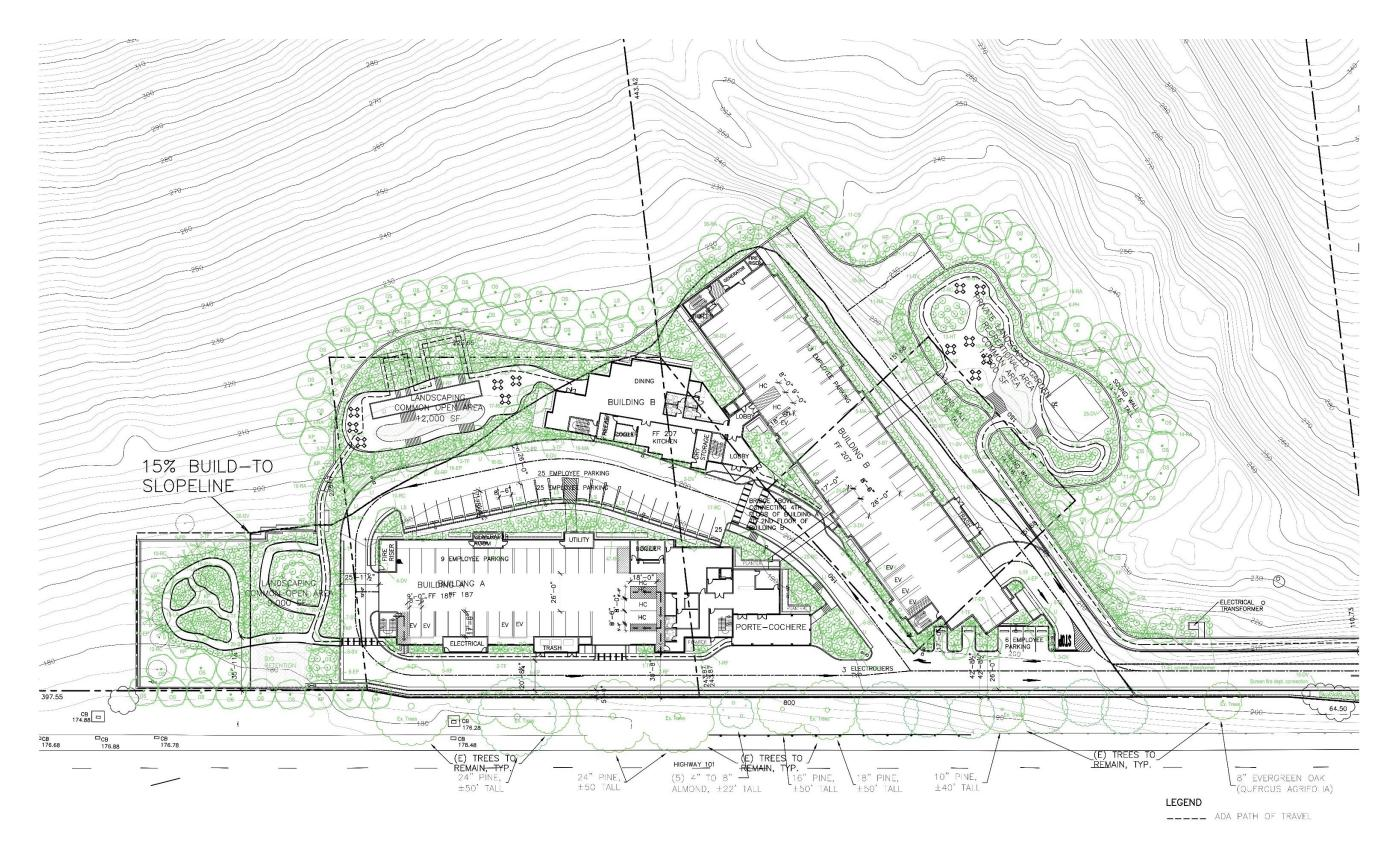




3 ACRE PUBLIC/QUASI PUBLIC



## **ENLARGED SITE PLAN**



## PHOTO SIMULATIONS




ON LAND ACROSS 101 WEST OF THE SITE




TRAVELLING SOUTHBOUND ON 101, A ½ MILE NORTH OF THE SITE



TRAVELLING NORTHBOUND ON 101@ HASSLER







THE SITE HAS BEEN OCCUPIED FOR NEARLY 100 YEARS



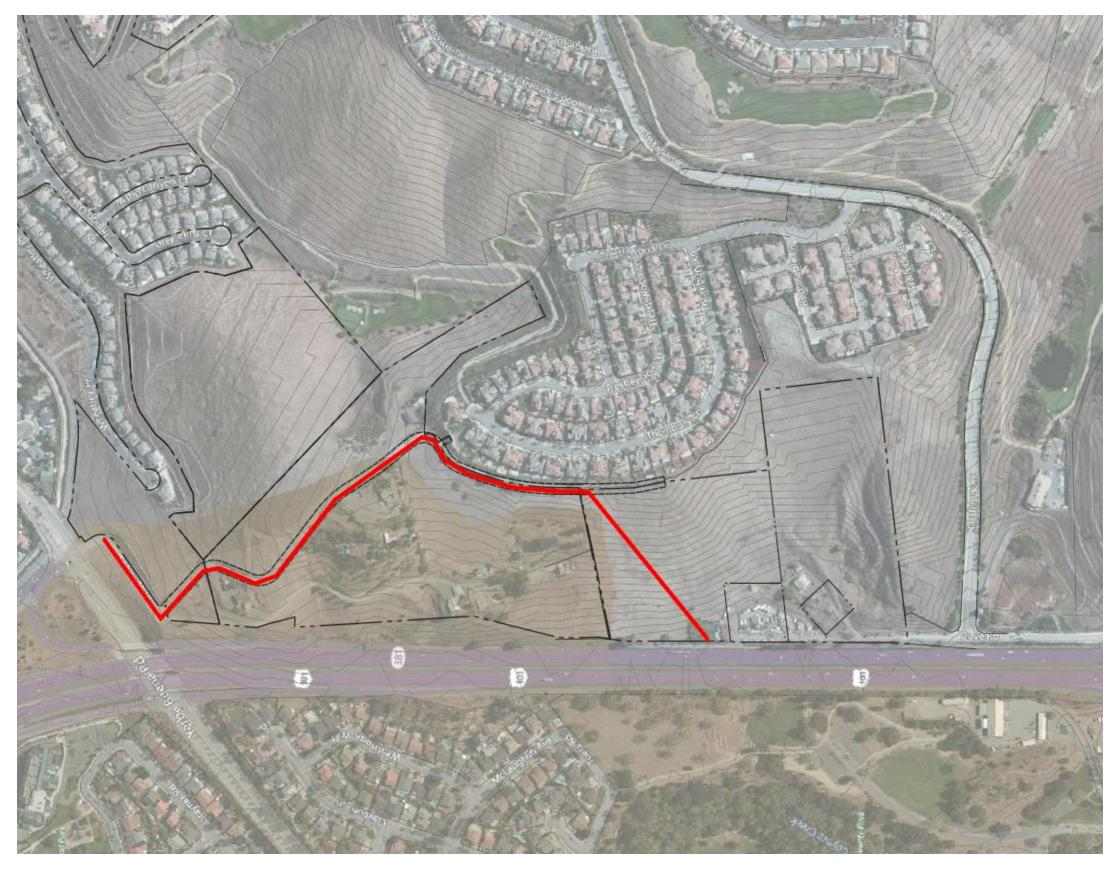






**ENVIRONMENT** 

## **SEWER LAYOUT**



PROVIDE SEWER STUB OUTS FOR ALL PROPERTIES ON DOVE HILL ROAD

## Thank You