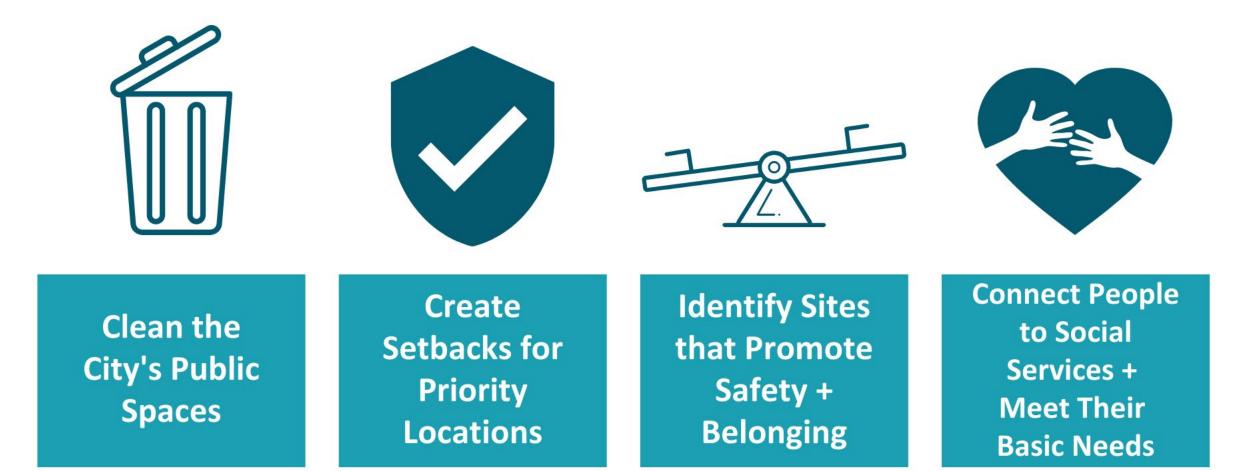
## City Roadmap Priority: Encampment Management & Safe Relocation Policy

May 3, 2022 – City Council Item 7.1

Jon Cicirelli, PRNS Director Andrea Flores Shelton, Deputy Director, PRNS Community Services Olympia Williams, Division Manager, PRNS BeautifySJ Nicolle Burnham, Deputy Director, PRNS Capital Team Jacky Morales-Ferrand, Director of Housing Ragan Henninger, Deputy Director, Homeless Response



## **Encampment Management Objectives**



# Why Encampment Management?

#### EQUITABLE

Abatements are minimized to limit impacting the most vulnerable people in our society who are disproportionately people of color.

#### **EFFECTIVE**

Implementation of increased trash pickups to weekly at approximately 200 encampments and enrolled over 400 Cash for Trash participants.


#### **EFFICIENT**

Moving to an abatement and clean-up strategy that aligns physical deterrents and uses enforcement tools to reduce the reoccurrence in priority, protected areas such as waterways and trails.



# What is **Encampment Management?**

- Acknowledges that people live outside and can be serviced in areas located outside of setbacks
- Provides sanitation and housing outreach services
- Engages with unhoused residents for cooperation in maintaining clean, organized encampment sites
- Monitor and enforce setbacks
- Coordinates with key internal and external partners on strategy, coordination, operations







What is an Escalated Clean-Up?

Example: Watson Park at Coyote Creek Watershed

## What Does Success Look Like?

•Removed 96,580 lbs. of trash/debris over 3 days

- Valley Water Joint Project
- 50 Volunteers from Keep Coyote Creek Beautiful provided 4th day of litter removal

•Towed 14 inoperable/dumped vehicles in cooperation with SJPD

Installed a natural deterrent to limit vehicles

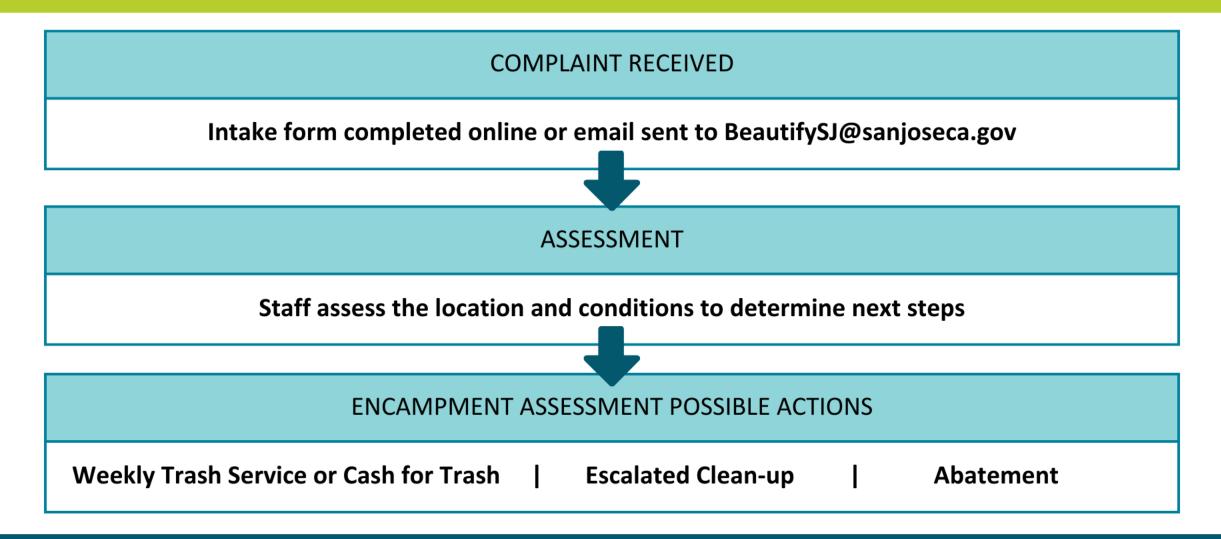
•Long-time unhoused resident accepted permanent supportive housing in partnership with Housing Department and HomeFirst

•Enrolled 26 remaining unhoused residents in Cash for Trash





# **Encampment Assess Process**





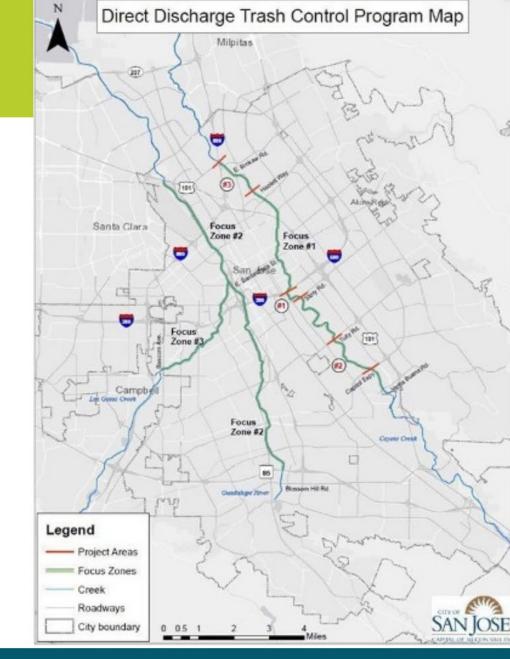
## **Encampment Setback Guidelines**

Locations	Conditions
School Buffer Zone	<ul> <li>Tents, built structures, or other belongings that are erected or stored within 150' of an elementary, middle, or high school property.</li> </ul>
Blocking Public Right-of-Way	<ul> <li>Sidewalks</li> <li>Streets</li> <li>Trails</li> <li>Medians</li> <li>Permitted events at City facilities</li> <li>City facility (park restroom, playground, community center, library, fire station, etc.)</li> </ul>
Health and Safety Conditions	<ul> <li>Fire danger</li> <li>Vehicle or Pedestrian Danger</li> <li>Unauthorized access to electrical/utilities</li> <li>Potential for drowning if flooding occurs</li> <li>Significant reoccurring or unresolved unsanitary conditions</li> <li>Severe vector control issue</li> </ul>
Obstruction to Critical Infrastructure	<ul> <li>Infrastructure Degradation</li> <li>Public Operations and Maintenance</li> <li>Construction project (on land or waterways)</li> <li>Hospital and Trauma Centers</li> </ul>



#### Waterways

- City of San José has 136 miles of waterways
- The Direct Discharge Trash Control Program focuses on 27 miles of waterways
- Environmental Services Department secured a \$1.54 million EPA grant
- In 22/23 BeautifySJ will implement focused trash collection in DDTCP
- BeautifySJ received grant funds from Valley Water to
  - Conduct cleanups along Coyote Creek at the Tully Ballfields area
  - Expand the Cash for Trash to encampments along waterways





#### **Guadalupe Gardens Update**

- Stage 1 and Stage 2 have been abated and remain encampment free
- Started abatement process to meet the current FAA deadline of June 30, 2022
- Ongoing removal of trash and inoperable/unclaimed vehicles in Stage 3
- Trail areas will be cleared to ensure that they are accessible to bicyclists and pedestrians by June 30, 2022
- Vehicle Prevention Project construction begins in Fall 2022 to reduce vehicle access to trail areas between Hedding and Coleman





## **Prototype Park**

Outreach Meeting: April 4, 2022 On-Line Survey: 148 Responses

#### Key Changes:

- Disc Golf Smaller
- More Space for Urban Agriculture / Community Garden
- Relocate Dog Park Further from Creek
- Expand Park Yard
- Sinuous Gravel Walking Path with Potential to Pave in Future Phase
- Clarified Potential Future Commercial Use Along
   Coleman Avenue



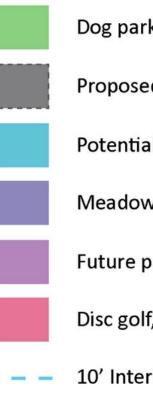




# **Prototype Park**



#### Legend



Dog park - 5 acres

Proposed park-yard expansion

Potential future commercial development

Meadows - 4 acres

Future partners / urban agriculture - 18 acres

Disc golf, interspersed with meadows - 13 acres

10' Interim walking path





## **Guadalupe Gardens – Housing Plan**

Housing Option	People Served	City Lead	City Cost	County Lead	County Cost	Timing
Coordinated entry (plus services)	26			26	\$880,800	May
Rapid Rehousing (plus services)	24	24	\$776,400			April
Housing Choice Vouchers (plus services)	50		\$566,900	50	\$1,664,600	TBD
Housing Problem Solving Unknown	4 27	4	\$127,600			TBD ongoing
Total	131	34	\$1,470,900	76	\$2,545,400	



#### 22-23 Objectives & Key Results

Implement dedicated weekly trash service at Direct Discharge Areas Implement bio-waste service needs for RVs and lived-in vehicles

#### Begin BeautifySJ Program Evaluation

Continue implementation of interagency partner agreements

Implement sites for SOAR Program expansion Complete Guadalupe Gardens + Vehicle Prevention Projects



City Roadmap Priority: Encampment Management & Safe Relocation Policy

May 3, 2022 – City Council Item 7.1

